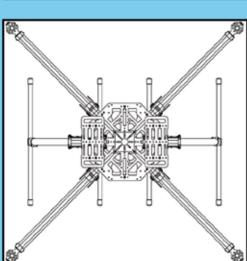
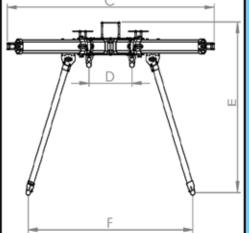


Monograph

Overview and Current Status of Remote Sensing Applications Based on Unmanned Aerial Vehicles (UAVs)







The ASPRS Student Advisory Council (SAC)ensuring Student Member representation in ASPRS and more.

SAC is a group of students committed to serving all of the student members of ASPRS. Our goal is to ensure that ASPRS is a Society that both benefits from student involvement and creates opportunities for those students.

SAC is led by a Council of seven students who meet monthly to discuss issues pertaining to ASPRS Student Members. What do they do?

 Organize special sessions of interest to students at ASPRS Annual and fall conferences. http://www.asprs.org/Annual-Conferences/ Program/



- Create networking opportunities during those conferences and bring together students looking for employment after graduation with potential employers in the industry.
- Inaugurate new programs within ASPRS.
- Design activities such as the **GeoLeague Competition** where students compete in teams using geospatial technology applications to solve a problem. http://www.asprs.org/Students/GeoLeague-Challenge-2014.html.



Promote student involvement in humanitarian projects such as crowdsourcing the manual interpretation of imagery in Somalia to identify shelters that are being used as homes by refugees. http://irevolution.net/tag/tomnod/.

All ASPRS Student Members are encouraged to become involved with SAC. Check out the SAC Social Networking sites and keep up with ongoing news.



Student Newsletter: http://asprssignature.blogspot.com/ Facebook page: https://www.facebook.com/pages/ASPRS-Student-Advisory-Council/117943608233122 LinkedIn Group: http://www.linkedin.com/groups?home=&gid=2487675&trk=anet_ug_hm Email: asprs.chairsac@gmail.com



ASPRS 2015 Annual Conference Tampa Bay Marriott Waterside Hotel Tampa, Florida May 4-8, 2015

are the





JOIN ASPRS TODAY! Benefits of ASPRS Membership

The benefits of membership in the American Society for Photogrammetry and Remote Sensing far exceed the initial investment.

Member benefits and services include:

- Monthly issue of *Photogrammetric Engineering* & *Remote Sensing* (*PE&RS*)
- · Discounts on all ASPRS publications
- Job Fair Access
- Discounts on registration fees for ASPRS Annual Meetings and Specialty Conferences
- · Discounts on ASPRS Workshops
- Receipt of Region Newsletter
- Region specialty conferences, workshops, technical tours and social events

- · Opportunity to participate in ISPRS activities
- · Invitations to Technical Committee and Division meetings
- Local, regional, national and international networking opportunities
- Eligibility for over \$18,000 in National and Region awards, scholarships and fellowships
- Opportunity to Access the ASPRS Membership Directory on the internet (search for other active individual members, sustaining members, and certified professionals)

VISIT HTTP://WWW.ASPRS.ORG/JOIN-NOW.HTML FOR MORE DETAILS!

PHOTOGRAMMETRIC ENGINEERING & REMOTE SENSING PHOTOGRAMMETRIC ENGINEERING & REMOTE SENSING The official journal for imaging and geospatial information science and technology April 2015 Volume 81 Number 4

COLUMNS

Letter from Alan Mikuni PE CP	256
Professional Insight—An Interview with	264
Bryan Conner, MapJoy LLC.	
Grids and Datums— <i>Republic of Sudan</i>	265
Mapping Matters	269
Book Review— <i>Close-Range</i>	273
Photogrammetry and 3D Imaging	

ANNOUNCEMENTS

Correction	274
In Memoriam—Jim Merchant	275
IGTF—Rethinking the ASPRS Annual	276
Meeting	
New ASPRS Positional Accuracy	277
Standards for Digital Geospatial Data	
ASPRS Welcomes New Book	277
Review Editor	
Pre-Registration and Call for	278
Abstracts for UAS Mapping Reno	
Imagery Portal Naming Contest—Ideas	279
Needed	
April GeoByte— Using LiDAR to	331
Study Forests	
2014 Reviewers	333
Call for Papers	334

DEPARTMENTS


Certification ASPRS News
New Members
Industry News
Calendar
Forthcoming Articles
Who's Who in ASPRS
Sustaining Members
Instructions for Authors
Membership Application

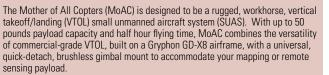
HIGHLIGHT ARTICLE

257 Testing a Small UAS for Mapping Artisanal Diamond Mining in Africa

Katherine C. Malpeli and Peter G. Chirico







In a UAS world of unknowns, the near future will be visual line of sight. The MoAC affordably provides the opportunity and versatility for operators to see how UAS can work for them. Sensor and system developers can begin to adapt their technologies for UAS or downsize for SUAS if that's their business plan.

The MoAC is designed for productivity, including features such as weatherization, folding replaceable arms, less expensive and quieter tri-blade folding propellers, and a power distribution safety feature that enables you to operate the flight management system, gimbal and payload without arming the

motors. Finally, a choice between waypoint mapping or stick control means you can map or inspect, indoors or outdoors

For information on developing your UAS workflow or sensor with the MOAC, please visit Unmanned Experts' webpage at www.unmannedexperts.com, call 334-578-2900, or e-mail operations@unmannedexperts.com.

PEER-REVIEWED ARTICLES

281 Overview and Current Status of **Remote Sensing Applications Based** on Unmanned Aerial Vehicles (UAVs)

Gonzalo Pajares

A monograph presenting an overview of the current status of UAVs and remote sensing applications based on unmanned aerial platforms equipped with a combination of specific sensors and instruments, including an expanded list of technical references.

CLOSE-RANGE PHOTOGRAMMETRY

AND 3D IMAGING

LETTER FROM ALAN MIKUNI PE CP, ASPRS PAST PRESIDENT AND CO-CHAIR UAS MAPPING 2015 RENO



Dear Reader,

If you mention the term "Unmanned Aircraft Systems" or "UAS" in casual conversation with family, friends, or colleagues, you might get the reaction of either a puzzled look or a "what's that?" (or both). In an immediate attempt to clarify, you might say "you know, *drones*." Then, you will probably observe

some level of recognition, likely based on perceptions gleaned from news reports from foreign military theaters-of-operation, and less-than-positive.

Of course, for those of us in the geospatial professions, UAS are rapidly becoming familiar features of how research, applications, and business are conducted in the imaging and geospatial technology world. Another term, "disruptive technology," aptly describes what effect UAS are having on ASPRS disciplines. The traditional means by which data are acquired, how the data are processed, and the array of applications for aerial data have been altered dramatically. Interest in the fundamentals of ASPRS disciplines seems to be on the rise, and, as one ASPRS member recently exclaimed, photogrammetry is alive and well, thank goodness! Aerial mapping will never be the same.

It gives me great pleasure to introduce two papers devoted to the topic of UAS in this issue of *PE&RS*. The Highlight Article, "Testing a Small UAS for Mapping Artisanal Diamond Mining in Africa", by Katherine C. Malpeli and Peter G. Chirico, presents a fascinating look at a particularly unique application for UAS. Aspects of an adage related to UAS, that they are useful for work that is "dull, dirty, or dangerous", are demonstrated by the authors of this paper. The work of aerial image acquisition of socall "blood diamond" mines and mining operations is dangerous for the human scientists in strife-torn West and Central Africa. Such activities are similarly dangerous for the quad-copter UAS as native birds see the aircraft as a territorial threat, much like the human residents of the region view human intruders. In his monograph on UAS, "Overview and Current Status of Remote Sensing Applications Based on Unmanned Aerial Vehicles (UAVs)", Gonzalo Pajares provides you an extensive treatise on available remotely piloted aircraft, in particular, UAS platforms, associated airborne sensors, their capabilities, and a glimpse at the variety of applications for them. The author describes the variety of fixed-winged and rotary-winged UAS, e.g., multi-rotor "copters". He also delves into the variety of sensors like RGB, infrared, multispectral and hyperspectral cameras, LiDAR, and radar/synthetic-aperture radar. He also describes a variety of applications for these intriguing systems. The author concludes by providing hundreds of references to enable the reader to investigate further. Please enjoy and learn from the perspectives

continued on page 272

PHOTOGRAMMETRIC ENGINEERING & REMOTE SENSING



JOURNAL STAFF

Publisher Dr. Michael Hauck Editor Russell G. Congalton Technical Editor Michael S. Renslow Assistant Editor Jie Shan Assistant Director — Publications Rae Kelley Electronic Publications Manager/Graphic Artist Matthew Austin

Photogrammetric Engineering & Remote Sensing is the official journal of the American Society for Photogrammetry and Remote Sensing. It is devoted to the exchange of ideas and information about the applications of photogrammetry, remote sensing, and geographic information systems. The technical activities of the Society are conducted through the following Technical Divisions: Geographic Information Systems, Photogrammetric Applications, Lidar, Primary Data Acquisition, Professional Practice, and Remote Sensing Applications. Additional information on the functioning of the Technical Divisions and the Society can be found in the Yearbook issue of *PE&RS*.

Correspondence relating to all business and editorial matters pertaining to this and other Society publications should be directed to the American Society for Photogrammetry and Remote Sensing, 5410 Grosvenor Lane, Suite 210, Bethesda, Maryland 20814-2144, including inquiries, memberships, subscriptions, changes in address, manuscripts for publication, advertising, back issues, and publications. The telephone number of the Society Headquarters is 301-493-0290; the fax number is 301-493-0208; web address is www.asprs.org.

PE&RS. *PE&RS* (ISSN0099-1112) is published monthly by the American Society for Photogrammetry and Remote Sensing, 5410 Grosvenor Lane, Suite 210, Bethesda, Maryland 20814-2144. Periodicals postage paid at Bethesda, Maryland and at additional mailing offices.

SUBSCRIPTION. For the 2014 subscription year, ASPRS is offering two options to our *PE&RS* subscribers -- an e-Subscription and the print edition. E-subscribers can plus-up their subscriptions with printed copies for a small additional charge. Print subscriptions are on a calendar-year basis that runs from January through December. Electronic subscriptions run for twelve months on an anniversary basis. We recommend that customers who choose both e-Subscription and print (e-Subscription + Print) renew on a calendar-year basis. The new electronic subscription includes access to ten years' of digital back issues of PE&RS for online subscribers through the same portal at no additional charge. Please see the <u>Frequently Asked Questions</u> about our journal subscriptions.

The rate of the e-Subscription (digital) Site License Only for USA and Foreign: \$899.00; e-Subscription (digital) Site License Only for Canada*: \$944.00; Special Offers: e-Subscription (digital) Plus Print for the USA: \$1,160.00; e-Subscription (digital) Plus Print Canada*: \$1,224.00; e-Subscription (digital) Plus Print Outside of the USA: \$1,175.00; Printed-Subscription Only for USA: \$959.00; Printed-Subscription Only for Canada*: \$1,013.00; Printed-Subscription Only for Other Foreign: \$974.00. *Note: e-Subscription/Printed-Subscription Only/e-Subscription Plus Print for Canada include 5% of the total amount for Canada's Goods and Services Tax (GST#135123065).

POSTMASTER. Send address changes to *PE&RS*, ASPRS Headquarters, 5410 Grosvenor Lane, Suite 210, Bethesda, Maryland 20814-2144. CDN CPM #(40020812)

MEMBERSHIP. Membership is open to any person actively engaged in the practice of photogrammetry, photointerpretation, remote sensing and geographic information systems; or who by means of education or profession is interested in the application or development of these arts and sciences. Membership is for one year, with renewal based on the anniversary date of the month joined. Membership Dues include a 12-month subscription to PE&RS. Subscription is part of membership benefits and cannot be deducted from annual dues. Beginning with the January 2014 issue of PE&RS, all members outside of the USA will receive access to the full digital edition of the journal rather than the printed copy. Dues for ASPRS Members outside of the USA will receive access to the full digital edition of is \$50 for USA and Canada; \$60 for Other Foreign (E-Journal – No hard copy for all Students); for Associate Members it is \$100 (member must be under the age of 35, see description on application in the back of this Journal). A tax of 5% for Canada's Goods and Service Tax (GST #135123065) is applied to all members residing in Canada

COPYRIGHT 2015. Copyright by the American Society for Photogrammetry and Remote Sensing. Reproduction of this issue or any part thereof (except short quotations for use in preparing technical and scientific papers) may be made only after obtaining the specific approval of the Managing Editor. The Society is not responsible for any statements made or opinions expressed in technical papers, advertisements, or other portions of this publication. Printed in the United States of America.

PERMISSION TO PHOTOCOPY. The appearance of the code at the bottom of the first page of an article in this journal indicates the copyright owner's consent that copies of the article may be made for personal or internal use or for the personal or internal use of specific clients. This consent is given on the condition, however, that the copier pay the stated per copy fee of \$3.00 through the Copyright Clearance Center, Inc., 222 Rosewood Drive, Danvers, Massachusetts 01923, for copying beyond that permitted by Sections 107 or 108 of the U.S. Copyright Law. This consent does not extend to other kinds of copying, such as copying for general distribution, for advertising or promotional purposes, for creating new collective works, or for resale.

TESTING A SMALL UAS FOR MAPPING ARTISANAL DIAMOND MINING IN AFRICA

BY KATHERINE C. MALPELI AND PETER G. CHIRICO



Introduction—Conflict Diamonds, Artisanal Mining, and Remote Sensing

Remote sensing technology is advancing at an unprecedented rate. At the forefront of the new technological developments are unmanned aircraft systems (UAS). The advent of small, lightweight, low-cost, and user-friendly UAS is greatly expanding the potential applications of remote sensing technology and improving the set of tools available to researchers seeking to map and monitor terrain from above. In this article, we explore the applications of a small UAS for mapping informal diamond mining sites in Africa. We found that this technology provides aerial imagery of unparalleled resolution in a data-sparse, difficult to access, and remote terrain.

This work stems from a long-term project carried out by the U.S. Geological Survey (USGS), the U.S. Department of State (DOS), and the U.S. Agency for International Development (USAID) in support of the Kimberley Process (KP), an international initiative aimed at preventing the flow of conflict diamonds. Concerns that natural resources were being used to fund conflicts first surfaced in the late 1990s and early 2000s during the brutal civil wars in Sierra Leone, Liberia, and Angola. During these conflicts, profits from diamond mining were exploited by rebel groups to purchase arms and finance the wars (Le Billon, 2008). The terms "blood diamonds" and "conflict diamonds" evolved as a result and were popularized to

describe such scenarios. In an effort to halt the trade of conflict diamonds, the KP was initiated in 2003 to impose and enforce regulations on diamond producing, importing, and exporting countries. As of 2014, 81 countries were members of the KP.

Countries whose diamonds are produced through artisanal and small-scale mining (ASM), an activity in which individuals use only simple tools to mine, face unique challenges in adhering to the KP's regulations. ASM sites are often remote and spread over vast territories, and the diamonds found are frequently sold into informal networks, making it very difficult to track production – a key requirement of the KP. To support the KP and DOS in monitoring efforts, the USGS has been conducting country-scale diamond resource and production assessments in West and Central Africa since 2007.

In recent years, there has been an increased push by national governments and the international development community to formalize ASM. Formalization involves legalizing ASM, registering miners, delineating mining zones, and establishing a legal flow chain through which production is intended to move. The ability to map and monitor artisanal diamond mining sites is a necessary step towards achieving formalization. Doing so helps to identify where mining is taking place, the extent of activities, the amount of production, and how the activity and production change over time. The USGS is currently spearheading research on the applications of remote sensing technologies for mapping artisanal diamond mining sites. The USGS is using high-resolution panchromatic and multispectral satellite imagery, in combination with field observations, to successfully identify ASM activities and estimate the production in diamond mining zones throughout the region (Chirico and Malpeli, 2013; Kauffmann et al., 2013). While a useful tool, satellite imagery has its limitations, such as atmospheric constraints (cloud cover, haze, smoke, etc.), temporal resolutions that fail to capture the dynamic nature of ASM sites, and spatial resolutions that can be inadequate for identifying fine-scale features. With the advent of small, low-cost, and user-friendly UAS, the USGS and USAID recently began collaborating to explore the application of this out with small, lightweight aerial vehicles that have short flight ranges and limited flying altitudes (Paneque-Gálvez et al., 2014; Hardin and Jensen 2011). Such UAS can only carry light payloads, so small consumer-grade (non-metric) digital cameras are the most commonly used sensors. However, UAS technology is continually evolving, and infrared, multispectral, thermal, hyperspectral, LiDAR, and Synthetic Aperture Radar (SAR) systems are also being tested on UAS (Hardin and Jensen, 2011).

technology for mapping and monitoring ASM. Specifically, the team is using UAS technology to support USAID's Property Rights and Artisanal Diamond Development (PRADD) project's efforts to formalize ASM in Guinea. In June 2014, a USGS and USAID team used a small UAS to map artisanal diamond mining sites in the Forecariah Prefecture of western Guinea (Figure 1). Building on a previously completed countryscale assessment of Guinea's diamond deposits in 2012 (Chirico et al., 2012), this current effort seeks to create detailed site maps and generate very-high resolution digital elevation models (DEMs) of the region to better inform diamond production evaluations.

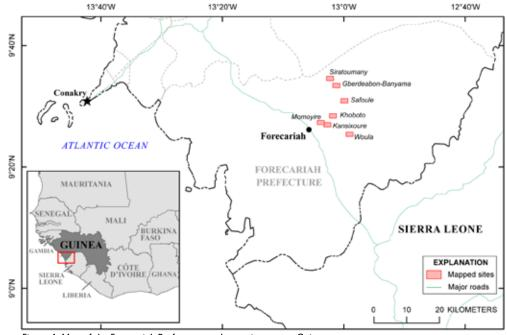


Figure 1. Map of the Forecariah Prefecture study area in western Guinea.

UAS FOR ENVIRONMENTAL RESEARCH

While the development of UAS technology has been driven largely by military requirements, it is increasingly being employed for civilian applications (Hardin and Jensen, 2011). Researchers began investigating the development of remotelypiloted vehicles for environmental applications in the 1980s. Early research encountered numerous challenges such as navigation and aircraft control difficulties, limited payload capacities, and difficulties in ensuring complete target coverage (Tomlins, 1983). Many of these challenges have since been addressed, and within the past 7 to 8 years small UAS technology capable of environmental data collection has become widely available. Today, researchers are using UAS for a variety of environmental purposes including precision agriculture, soil assessments, and vegetation, habitat, and biodiversity monitoring (Hardin and Hardin, 2010).

While numerous types of UAS are now available, most environmental research employing this technology is carried

USING A UAS TO MAP ARTISANAL MINING ACTIVITIES IN GUINEA

In June 2014, a joint USGS/USAID team employed a small (350 mm x 350 mm; 670 g) battery-powered rotary-wing quadcopter to collect data at seven artisanal diamond mining sites in the Forecariah Prefecture of western Guinea (Figures 1 and 2). Two lightweight (74 g) non-metric digital cameras were tested on the quadcopter. The first camera (Camera 1) had a 2.5 mm wide-angle lens (101.96° horizontal Angle of View (AOV), 84.6° vertical AOV) and was used to collect nadir, oblique, and reverse oblique videography at a rate of 30 frames per second. The second camera (Camera 2) had a 7.5 mm low distortion lens (44.72° horizontal AOV, 33.39° vertical AOV) and was used to collect nadir still frame photography at a rate of 2 frames per second. The quadcopter was powered with 2200 milliampere-hour (mAh) or 2600 mAh lithiumpolymer (LiPo) batteries, which enabled a flight time of 8-12 minutes per battery.



Figure 2. A PRADD team member flying the UAS at an artisanal diamond mining site.

The quadcopter was flown multiple times over each site, at an altitude of 100 m. At this flying height, Camera 2 had a field of view (FOV) height of 64 m and width of 85 m, resulting in still photography with a horizontal image resolution of 2.13 cm at nadir. However, in our evaluations of the imagery, we calculated an image resolution range of 2-4 cm, due to slight variations in flying height and view angle. A photo collection rate of 2 frames per second resulted in about 800 photos per 0.1 km², with a forward overlap of greater than 80% and a sidelap of approximately 60%. Utilizing a wide-angle lens on Camera 1 to collect video resulted in a wider FOV height and width (102 m and 256 m, respectively) but a lower image resolution (Figure 3).





Figure 3. A mosaic of several oblique images of the Siratoumany site in the Forecariah Prefecture study area in western Guinea captured from video collected using the wide-angle lens camera.


Benefits of Using a UAS

While UAS are currently being used for numerous environmental mapping applications, to our knowledge this project represents the first time a UAS has been used for mapping ASM. One of the principle benefits of using a UAS for this application is that very high-resolution data can be collected over a relatively large area in a short amount of time. In this study, the UAS collected data at an approximate rate of 1.5 km² (150 hectares) per hour. Small UAS have low operational flying altitudes (typically 50-300 m) and therefore the resolution of the data significantly enhances visual image analysis (Galvez et al., 2014) (Figure 4). The resolution of the data collected in Guinea allowed us to clearly distinguish active pits from inactive pits, locate and measure piles of extracted gravel and sedimentary layers, and detect changes in water color and sediment properties (Figures 5 and 6). The ability to map an entire site from one or two field locations is particularly beneficial for ASM research, as mine sites are often located in remote areas, can be several square kilometers in size, and sections of sites may be inaccessible or even dangerous for researchers to traverse due to a lack of roads, surficial disturbance due to mining, or other challenging terrain. Utilizing a UAS, the field team was able to acquire complete aerial coverage of a site in under an hour.

Figure 4. An example of UAS imagery collected at 100 m altitude over the Khoboto site in the Forecariah Prefecture study area in western Guinea.

Figure 5. Comparison of the spatial resolution of the UAS imagery (A) collected at the Banyama site in the Forecariah Prefecture in western Guinea with a pan-sharpened high-resolution (0.5 m) multispectral satellite image (B) of the same site.

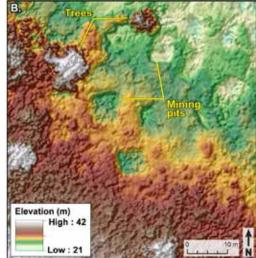
Figure 6. A low altitude photo of miners working at a pit in the Forecariah Prefecture study area in western Guinea collected using the UAS.











tion (m)

FIEVO

"To our knowledge this project represents the first time a UAS has been used for mapping ASM".

> Figure 8. A three-dimensional diagram of a DSM with a UAS image overlay of a subset of the Gberdeabon study site in the Forecariah Prefecture of western Guinea.

> > Distance (m)

Figure 7. A subset of a UAS image mosaic collected at the Gberdeabon site (A) and a 10 cm resolution digital surface model (DSM) of the same site in the Forecariah Prefecture of western Guinea, derived from the UAS imagery using SfM techniques (B). The DSM incorporates both vegetation and tree cover features as well as ground elevation showing mining pits.

This relative ease of data collection also translates into greater survey repeatability. ASM is a dynamic activity in which mine sites change rapidly. The ability to frequently collect imagery of sites will greatly improve our understanding of ASM and how sites, and therefore production, evolve over time. A goal of this project is to conduct repeat flights of the sites within six months to acquire the data necessary to perform a change detection analysis. Of further significance is the ability to collect high-quality imagery under cloudy conditions, due to the low operational flying altitudes of small UAS. This is of particular value when working in tropical climates. Other benefits include the small size of many UAS, which makes transportation into the field easier, as well as the vertical take-off and landing and hovering capabilities of rotary-wing UAS, which improves operability in terrains with dense vegetation and disturbed topography.

DATA ANALYSIS

Analysis of the UAS data collected in Guinea is currently underway. The nadir aerial images are being used to develop 10 cm resolution DEMs of each mine site. High-resolution ortho-image mosaics are being developed from the nadir image frames, the DEM data, and from field GPS control points. Together, the ortho-images and DEMs will help us to model the geomorphology of the terrain and enable us to better understand and identify areas of diamond deposition in the region. Products are being generated using both structure from motion (SfM) and traditional photogrammetric software algorithms, so that comparisons can be made to evaluate the costs and benefits of data processing in each environment (Figures 7 and 8). In addition, the PRADD project is utilizing the aerial videos and oblique still imagery captured using Camera 1 (wide angle lens) to conduct participatory mapping with local communities in Forecariah Prefecture to delineate mining and agricultural zones. This will assist with the formalization of property rights, thus reducing local-scale conflicts over land use.

DENTIFIED CHALLENGES

While we identified numerous benefits to using UAS technology for collecting data at ASM sites, we also encountered several challenges. First, if a UAS has never been flown before in the country, as was the case in Guinea, there will likely be no set of established protocols to follow to acquire approval. Therefore, it was the team's responsibility to identify a process for contacting the appropriate authorities in Guinea to acquire permission to fly the UAS. This involved receiving signed letters from the Minister of Mines and Geology, the Minister of Transportation, and consent from the ministers of Defense and the Interior. This step was achieved several months prior to fieldwork by U.S. Embassy and USAID staff based in Guinea. Equally as important as acquiring permission at the national government level was informing local communities near the field sites about the planned UAS mission. Because UAS in many parts of the world may be perceived as synonymous with military drones, it was critical that we educate the local population about the mission. To accomplish this, prior to fieldwork PRADD staff traveled to villages and mining sites to conduct a public relations campaign to notify local populations that the UAS would be flown in the area and to explain why it was being flown and what to expect. During the flight missions the team immediately downloaded and played video collected by the UAS for miners and villagers as a follow-up to the information campaign and to let them see their local landscapes from a birds-eye perspective. These steps added significant time to the field mission, but were essential to gaining the trust of local populations.

Other challenges are unique to flying a UAS in a developing country or remote location. In Guinea, there was no consistent source of power available for the team to recharge the LiPo and camera batteries. Electricity was available for only a few hours each night via generator, so the field team needed to plan accordingly to procure enough fuel and generator time to charge the equipment. In addition, due to the remote nature of the field sites, the team needed to prepare in advance for foreseeable maintenance problems, and thus brought spare parts for the UAS, such as extra propellers, engines, and a basic toolset.

Weather conditions also posed challenges. While the UAS can collect data under cloud cover, moderate to strong winds and rain remain limiting factors and prohibit data collection. Conversely, flying in bright sun conditions made maintaining constant visual contact with the UAS, a necessary safety parameter, more difficult. Finally, an interesting challenge that was not foreseen by the team involved interactions with territorial birds. In particular, the pied crow (*Corvus albus*), found throughout sub-Saharan Africa, exhibited territorial harassing behavior on more than one occasion with the UAS. Given the small size of the UAS and the relatively large size of the crow and other predatory birds in West Africa, interactions of this nature are of a concern, though are perhaps unavoidable.

THE IMPLICATIONS OF UAS TECHNOLOGY FOR ASM RESEARCH

The very high-resolution imagery and videography collected by the UAS is facilitating the development of image maps and terrain models of the mining sites and surrounding areas in the Forecariah Prefecture at an unprecedented scale. An abundance of information is being gathered from these products, ranging from the scope of mining activities, the location of mining within the landscape, the amount of activity at each site, the impact of mining on the surrounding environment, and the type of mining activities being conducted at the time of image collection. The immediate application of this information will be to assist the PRADD project in working with the Guinean government to select appropriate zones to parcel for artisanal mining based on diamond potential, an important step towards formalization and resource governance. Interpretation of the data will also assist with the identification of abandoned mine sites that can be remediated into other income-generating activities, such as fish farming and vegetable gardens, thus helping to reduce the long-term environmental degradation caused by ASM.

We are only beginning to uncover the many potential applications of UAS technology for environmental remote sensing. For ASM research, it will greatly enhance our ability to map and monitor difficult-to-access and dynamic mining sites. The level of detail garnered from UAS flight data is unparalleled and will serve diverse purposes, from helping governments and local communities allocate land for mining, to enabling researchers to identify landforms with greater diamond potential. Small UAS technology is still a relatively new innovation and therefore still faces challenges; however, UAS provide many advantages over traditional satellite remote sensing, and its applications will only expand as the technology continues to grow.

REFERENCES

- Chirico, P.G., K.C. Malpeli, M.Van Bockstael, M. Diaby, K. Cissé, T.A. Diallo, and M. Sano, 2012. Alluvial diamond resource potential and production capacity assessment of Guinea, U.S. Geological Survey Scientific Investigations Report 2012-5256: 49 p.
- Chirico, P.G., and K.C. Malpeli, 2013. Reconnaissance investigation of the rough diamond resource potential and production capacity of Côte d'Ivoire, U.S. Geological Survey Scientific Investigations Report 2013-5185: 46 p.
- Kauffmann, M., D. Al Khudhairy, C. Louvrier, P.G. Chirico, and K.C. Malpeli, 2013. Joint EU-US methodology for monitoring alluvial diamond mining activities in Côte d'Ivoire, A European Commission (JRC) and U.S. Geological Survey (USGS) report: 30 p.
- Hardin, P.J., and T.J. Hardin, 2010. Small-scale remotely piloted vehicles in environmental research, *Geography Compass*, 4(9): 1297-1311.
- Hardin, P.J., and R.R. Jensen, 2011. Small-scale unmanned aerial vehicles in environmental remote sensing: Challenges and opportunities, *GIScience & Remote Sensing*, 48(1): 99-111.
- Le Billon, P., 2008. Diamond resource wars? Conflict diamonds and geographies of resource wars, *Annals of the Association of American Geographers*, 98(2): 345-372.
- Paneque-Gálvez, J., M.K. McCall, B.M. Napoletano, S.A. Wich, , and L.P. Koh, 2014. Small drones for communitybased forest monitoring: An assessment of their feasibility and potential in tropical areas, *Forests*, 5(6): 1481-1507.
- Tomlins, G.F., 1983. Some considerations in the design of low-cost remotely-piloted aircraft for civil remote sensing applications, *The Canadian Surveyor*, 37: 157-167.

PROFESSIONALINSIGHT

BRYAN CONNER, MAPJOY

INTERVIEW

Bryan Conner is co-founder and CEO of MapJoy LLC.

MAPJOY

What is your background and how did MapJoy come about?

A North Carolina native, I made my way to the University of Colorado Boulder for undergraduate work in Geography with an emphasis on Remote Sensing, Cartography, and GIS. Upon graduation, I was hired by a fellow CU alumnus as the second employee at a Photogrammetry startup where I logged thousands of hours compiling data with Zeiss P1, P3, and P33 Planicomp Analytical Stereo-plotters and Bentley Microstation 3D CAD Design and Modeling Software. The firm was recognized for its high quality work and expanded its service offerings to include project planning, ground control services, and aerial triangulation.

Prior to returning to graduate school at UNC's Kenan-Flagler Business School, I acquired Interferometric Synthetic Aperture Radar (IFSAR) data on four continents and sold turn-key Multi Telemetry Remote Sensing Ground Stations for a Southern California firm. Most recently, I've served as head of Finance for a North Carolina software company. Through UNC, I met MapJoy's Co-Founder, Will Potts, whose background is in Computer Science and Electrical Engineering. Our complementary backgrounds and awareness of a credible market opportunity lead to MapJoy.

Real Estate buyers/investors are currently more technologically savvy, self-sufficient, and informed than ever before. Everyday consumers are more open to using 3D technology. MapJoy was founded to help sellers better market their Real Estate assets, reach a larger potential buyer pool, and accelerate sales and leasing velocity. The software and service helps buyers make quicker and more informed purchasing decisions due to the increased transparency of the space and high quality information. Consumers want more than flat 2D photographs, lackluster virtual tours, and sometimes confusing 2D floorplans. Users love 3D environments as they get a better feel for the flow and layout of a property, which mitigates disappointment during the buy-sell process.

What is MapJoy?

MapJoy is a 3D mapping services firm focused on delivering innovative marketing solutions in the Real Estate industry. Today, MapJoy uses several COTS hardware devices for data acquisition while developing proprietary software and




value added offerings customers demand. MapJoy captures 3D high resolution panoramic imagery and underlying structural data to allow clients to navigate indoor environments. At MapJoy, our focus is on quality and excellent customer service. We are hiring and are always looking for high quality partnerships so please reach out to us!

What markets are best served with this technology?

Selected markets we are selling to are Vacation Rentals, Commercial Office, Historic Preservation, Public Use, Multifamily, Insurance, and Emergency Services. We have found early success in industries where the 3D models save significant time and expense from unneeded site visits, or where the models can be repurposed for many uses. In vacation rental our clients can showcase the same model to many customers over a number of sales cycles. In Multifamily we map unique floorplans for our clients and they are able to use the 3D models to represent similar rooms throughout the property. As the technology becomes more pervasive and data acquisition becomes commoditized, we anticipate many physical assets will maintain 3D virtual representations for property management and space planning.

What other services is MapJoy planning to release in the future?

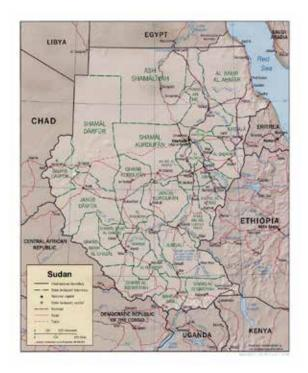
MapJoy is focused on providing premium 3D models to our customers and we pride ourselves on quality with regard to lighting, staging, and post production. As a result, our 3D models contain minimal superfluous data and data dropout. We plan to expand our service to include marketing performance analytics. As a service provider, we are nimble and will work to integrate with other COTS providers as this technology becomes commoditized and increasingly mobile.





rchaeological excavation of sites on the Nile above Aswan has confirmed human " habitation in the river valley during the Paleolithic period that spanned more than 60,000 years of Sudanese history. By the eighth millennium B.C., people of a Neolithic culture had settled into a sedentary way of life there in fortified mud-brick villages, where they supplemented hunting and fishing on the Nile with grain gathering and cattle herding. Contact with Egypt probably occurred at a formative stage in the culture's development because of the steady movement of population along the Nile River. Skeletal remains suggest a blending of negroid and Mediterranean populations during the Neolithic period (eighth to third millenia B.C.) that has remained relatively stable until the present, despite gradual infiltration by other elements. Northern Sudan's earliest historical record comes from Egyptian sources, which described the land upstream from the first cataract, called Cush, as "wretched." For more than 2,000 years after the Old Kingdom (ca. 2700-2180 B.C.), Egyptian political and economic activities determined the course of the central Nile region's history. Even during intermediate periods when Egyptian political power in Cush waned, Egypt exerted a profound cultural and religious influence on the Cushite people.

"Over the centuries, trade developed. Egyptian caravans carried grain to Cush and returned to Aswan with ivory, incense, hides, and carnelian (a stone prized both as jewelry and for arrowheads) for shipment downriver. Egyptian traders particularly valued gold and slaves, who served as domestic servants, concubines, and soldiers in the pharaoh's army. Egyptian military expeditions penetrated Cush periodically during the Old Kingdom. Yet there was no attempt to establish a permanent presence in the area until the Middle Kingdom (ca. 2100-1720 B.C.), when Egypt constructed a network of forts along the Nile as far south as Samnah, in southern Egypt, to guard the flow of gold from mines in Wawat. Around 1720 B.C., Asian nomads called Hyksos invaded Egypt, ended the Middle Kingdom, severed links with Cush, and destroyed the forts along the Nile River. To fill the vacuum left by the Egyptian withdrawal, a culturally distinct indigenous



kingdom emerged at Karmah, near present-day Dunqulah. After Egyptian power revived during the New Kingdom (ca. 1570-1100 B.C.), the pharaoh Ahmose I incorporated Cush as an Egyptian province governed by a viceroy. Although Egypt's administrative control of Cush extended only down to the fourth cataract, Egyptian sources list tributary districts reaching to the Red Sea and upstream to the confluence of the Blue Nile and White Nile rivers. Egyptian authorities ensured the loyalty of local chiefs by drafting their children to serve as pages at the pharaoh's court. Egypt also expected tribute in gold and slaves from local chiefs. Once Egypt had established political control over Cush, officials and priests joined military personnel, merchants, and artisans and settled in the region. The Coptic language, spoken in Egypt, became widely used in everyday activities. The Cushite elite adopted Egyptian gods and built temples like that dedicated to the sun god Amon at Napata, near present-day Kuraymah. The temples remained centers of official religious worship until the coming of Christianity to the region in the sixth century. When Egyptian influence declined or succumbed to foreign domination, the Cushite elite regarded themselves as champions of genuine Egyptian cultural and religious values.

"By the eleventh century B.C., the authority of the New Kingdom dynasties had diminished, allowing divided rule

in Egypt, and ending Egyptian control of Cush. There is no information about the region's activities over the next 300 years. In the eighth century B.C., however, Cush reemerged as an independent kingdom ruled from Napata by an aggressive line of monarchs who gradually extended their influence into Egypt. About 750 B.C., a Cushite king called Kashta conquered Upper Egypt and became ruler of Thebes until approximately 740 B.C. His successor, Painkhy, subdued the delta, reunited Egypt under the Twenty-fifth Dynasty, and founded a line of kings who ruled Cush and Thebes for about a hundred years. The dynasty's intervention in the area of modern Syria caused a confrontation between Egypt and Assyria. When the Assyrians in retaliation invaded Egypt, Taharqa (688-663 B.C.), the last Cushite pharaoh, withdrew and returned the dynasty to Napata, where it continued to rule Cush and extended its dominions to the south and east. Egypt's succeeding dynasty failed to reassert control over Cush. In 590 B.C., however, an Egyptian army sacked Napata, compelling the Cushite court to move to a more secure location at Meroe near the sixth cataract. For several centuries thereafter, the Meroitic kingdom developed independently of Egypt, which passed successively under Persian, Greek, and, finally, Roman domination. During the height of its power in the second and third centuries B.C., Meroe extended over a region from the third cataract in the north to Sawba, near present-day Khartoum, in the south. The pharaonic tradition persisted among a line of rulers at Meroe, who raised stelae to record the achievements of their reigns and erected pyramids to contain their tombs. These objects and the ruins of palaces, temples, and baths at Meroe attest to a centralized political system that employed artisans' skills and commanded the labor of a large work force. A well-managed irrigation system allowed the area to support a higher population density than was possible during later periods. By the first century B.C., the use of hieroglyphs gave way to a Meroitic script that adapted the Egyptian writing system to an indigenous, Nubian-related language spoken later by the region's people. Meroe's succession system was not necessarily hereditary; the matriarchal royal family member deemed most worthy often became king. The queen mother's role in the selection process was crucial to a smooth succession. The crown appears to have passed from brother to brother (or sister) and only when no siblings remained from father to son.

"Although Napata remained Meroe's religious center, northern Cush eventually fell into disorder as it came under pressure from the Blemmyes, predatory nomads from east of the Nile. However, the Nile continued to give the region access to the Mediterranean world. Additionally, Meroe maintained contact with Arab and Indian traders along the Red Sea coast and incorporated Hellenistic and Hindu cultural influences into its daily life. Inconclusive evidence suggests that metallurgical technology may have been transmitted westward across the savanna belt to West Africa from Meroe's iron smelteries. Relations between Meroe and Egypt were not always peaceful. In 23 B.C., in response to Meroe's incursions into Upper Egypt, a Roman army moved south and razed Napata. The Roman commander quickly abandoned the area, however, as too poor to warrant colonization. In the second century A.D., the Nobatae occupied the Nile's west bank in northern Cush. They are believed to have been one of several well-armed bands of horse- and camel-borne warriors who sold protection to the Meroitic population; eventually they intermarried and established themselves among the Meroitic people as a military aristocracy. Until nearly the fifth century, Rome subsidized the Nobatae and used Meroe as a buffer between Egypt and the Blemmyes. Meanwhile, the old Meroitic kingdom contracted because of the expansion of Axum, a powerful Abyssinian state in modern Ethiopia to the east. About A.D. 350, an Axumite army captured and destroyed Meroe city, ending the kingdom's independent existence.

"The emergence of Christianity reopened channels to Mediterranean civilization and renewed Nubia's cultural and ideological ties to Egypt. The church encouraged literacy in Nubia through its Egyptian-trained clergy and in its monastic and cathedral schools. The use of Greek in liturgy eventually gave way to the Nubian language, which was written using an indigenous alphabet that combined elements of the old Meroitic and Coptic scripts. Coptic, however, often appeared in ecclesiastical and secular circles. Additionally, early inscriptions have indicated a continuing knowledge of colloquial Greek in Nubia as late as the twelfth century. After the seventh century, Arabic gained importance in the Nubian kingdoms, especially as a medium for commerce. The Christian Nubian kingdoms, which survived for many centuries, achieved their peak of prosperity and military power in the ninth and tenth centuries. However, Muslim Arab invaders, who in 640 had conquered Egypt, posed a threat to the Christian Nubian kingdoms. Most historians believe that Arab pressure forced Nobatia and Mugurra to merge into the kingdom of Dungulah sometime before 700. Although the Arabs soon abandoned attempts to reduce Nubia by force, Muslim domination of Egypt often made it difficult to communicate with the Coptic patriarch or to obtain Egyptian-trained clergy. As a result, the Nubian church became isolated from the rest of the Christian world.

"In January 1899, an Anglo-Egyptian agreement restored Egyptian rule in Sudan but as part of a condominium, or joint authority, exercised by Britain and Egypt. The agreement designated territory south of the twenty-second parallel as the Anglo-Egyptian Sudan. Although it emphasized Egypt's indebtedness to Britain for its participation in the re-conquest, the agreement failed to clarify the juridical relationship between the two condominium powers in Sudan or to provide a legal basis for continued British presence in the south. Britain assumed responsibility for governing the territory on behalf of the khedive" (*Library of Congress Country Study, 2015*).

Slightly less than one-fifth the size of the United States, Sudan is bordered by the Central African Republic (175 km) (*PE&RS*, March 2012), Chad (1,360 km) (*PE&RS*, August 2014), Egypt (1,275 km) (*PE&RS*, November 2008), Eritria (605 km), Ethiopia (769 km) (*PE&RS*, March 2003), Libya (383 km) (*PE&RS*, June 2006), and South Sudan (2,184 km) in which "Sudan-South Sudan boundary represents 1 January 1956 alignment; final alignment pending negotiations and demarcation; final sovereignty status of Abyei region pending negotiations between Sudan and South Sudan." Sudan is a generally flat, featureless plain with a desert that dominates the north (*World Factbook, 2015*).

"Since 1899 cadastral mapping in the Sudan has been concentrated along the banks of the Nile from the Egyptian frontier to latitude 13° N., in the towns, and in the area of the Gezira, south of Khartoum, where cotton has been developed. These surveys were controlled by theodolite and steel tape either in the form of traverses or rectangulation. The early triangulation was used mainly to control topographical surveys, for it was essential to cover the whole country as rapidly as possible with a series of maps on scale 1:250,000. As a consequence much of this early triangulation is of a relatively low order of accuracy, indifferently marked on the ground, and unfit for inclusion in a framework for medium and large scale mapping. Brigadier Winterbotham's visit to the Sudan in 1929 led however to a revival of interest in the geodetic triangulation of the 30th Arc of Meridian. Lieut.-Col. S. L. Milligankk then Director of Surveys, made persistent efforts in face of the poverty of the country and the economic crisis to start the great work, and a length in 1935 a party under R.C. Wakefield went into the field. Progress was steady for five seasons and, by the time war intervened, two sections of the chain had been completed between the Egyptian frontier and latitude 13° 30' N" (Base Measurement in the Anglo-Egyptian Sudan, D. F. Musey, M.A., Empire Survey Review, Vol. X, No. 72, 1949, pp. 66-74).

Geodetic work started in the Sudan in 1935 as part of the survey of the "Arc of the 30th Meridian" from Norway to South Africa. The geodetic work in the Sudan was an extension of previous work through Europe and ended finally in Egypt; the origin for the Egyptian work was considered in establishing an origin for the work in the Sudan. The fundamental origin of the Egyptian chain is "Venus" station near Cairo. In 1874 a number of expeditions were led by British scientists to various European colonies in Africa and the Indian Ocean in order to simultaneously observe the transit of Venus for the purpose of precisely determining differences in longitude. Helwân Observatory situated on Az Zahra Hill in the Al Moqattam Hills, Qalyûbîya of Cairo was utilized for the observations, and the station was termed "F₁" where: $\Phi_0 = 30^{\circ} 01' 42.8591''$ N, $\Lambda_0 = 31^{\circ} 16' 33.6''$ East of Greenwich, the initial LaPlace azimuth being measured from Station O_1 (Helwân) to Station B_1 (Saccara), $\alpha_0 = 72^{\circ} 42' 01.20''$ from South, and $H_0 = 204.3$ m, based on mean sea-level at Alexandria. The Egyptian work was extended to Adindan which is just north of the Sudan border. The geographical positions of this station were computed according to the Hayford figure of 1909 where: a = 6,378,388 m, $\frac{1}{f} = 297$.

"In Mongalla minor triangulation completed a chain from the western limit of the survey along the Sudan-Uganda boundary to the Nile and was connected at Opari to the 1927 survey. Various disconnected surveys, from Gwynn's of 1901 to Whitehouse's of 1926, have been incorporated, and the values of all trigonometrical stations have been re-computed. When smoke from grass-fires caused the temporary cessation of the Mongalla survey, the inspector moved to Upper Nile and fixed astronomically some positions between the Nile and the Pibor at the request of the Egyptian Irrigation Department; latitude observations were made to a minimum of twenty pairs of stars, and longitude was determined by wireless time signals. Five new trigonometrical stations were fixed in the Nuba Mountains, and the position of Dilling was found by Astro-radio means to differ from that previously accepted by 7.01" in latitude and 29.106" in longitude. In a minor triangulation in the Hadendowa District of Kassala a base of 7,000 metres was measured near Tendera Wells and connected to Jebels Asoteriba and Musmar, which were fixed in 1902. A native surveyor was sent to make a plane-table survey in the Qala' en Nahl neighbourhood and measured a base of 3,500 meters along the Sennar-Gedaref railway, connecting up to Jebel Beila fixed by Gwynn in 1904" (Sudan Government: Annual Report of the Survey Department for the Year 1930, Empire Survey Review, pp. 139 & 140).

For the Sudan part of the arc, the origin of the geodetic work was in southern Egypt near Abu Simbel, south of Lake Nasser, at station Adindan where: $\Phi_0 = 22^\circ 10'07.1098'$ N, $\Lambda_0 = 31^\circ 29'21.6079''$ East of Greenwich, azimuth of line $Z_v - Y_v$: $\alpha_0 = 58^\circ 14' 28.45''$, deflection of the vertical: $\xi = +2.38''$, $\eta = -2.51''$, and the ellipsoid of reference was the Clarke 1880 (modified) where: a = 6,378,249.145 m and $^{1}/_{f} = 293.465$. The Blue Nile Datum of 1958 is the established classical datum of Sudan and much of North Africa. Adindan is the name of the origin, it is <u>not</u> the name of the datum; a most common mistake found in many "reference works."

In the period between 1935 and 1945 all the geodetic work in the Sudan was concentrated on the Arc of the 30^{th} Meridian as it would be the basis for the whole program. During this period, the arc was carried south to latitude 13° 45′ N. Throughout this work, the English-made Tavistock theodolite was used in the observations with sixteen sets of angles observed (A Geodetic Datum for The Sudan, M.O.Adam, Cornell University Thesis, June, 1967, 95 pages).

The other part of the Arc of the 30th Meridian from latitude 13° 45′ N to the boundary with Uganda was observed together with a number of first and second order chains during the period 1943 to 1952. Assistance on this work was given by the U.S. Army Map Service; one Party Chief was the late William Parkhurst that used a Wild Heerbrugg theodolite and moved from place to place via camel (*Personal communication, c.a. 1963*).

Based on a very recent analysis of 13 collocated points in the Sudan, the 3-parameter transformation **from** WGS84 datum **to** the Blue Nile Datum of 1958 (Adindan origin) has updated the NIMA values to $\Delta X = +162.6 \text{ m} \pm 0.3025 \text{ m}, \Delta Y = +15.1 \text{ m} \pm 0.3025 \text{ m}, \Delta Z = -204.5 \text{ m} \pm 0.3025 \text{ m}, \Delta Y = +15.1 \text{ m} \pm 0.3025 \text{ m}, \Delta Z = -204.5 \text{ m} \pm 0.3025 \text{ m}; \text{RMS} = 1.0906 \text{ m}$ (Common Point Coordinates Transformation Parameters Between Adindan (Sudan) New Ellipsoid and the World Geodetic System 1984 (GPS Datum) Coordinates Compared with Parameters of the American National Imagery and Mapping Agency (NIMA), Abdelrahim Elgizouli Mohamed Ahmed, International Journal of Advanced Research in Engineering and Applied Sciences, ISSN: 2278-6252, Vol. 2, No. 9, September 2014, pp. 26-39).

The contents of this column reflect the views of the author, who is responsible for the facts and accuracy of the data presented herein. The contents do not necessarily reflect the official views or policies of the American Society for Photogrammetry and Remote Sensing and/ or the Louisiana State University Center for GeoInformatics (C⁴G).

STAND OUT FROM THE REST EARN ASPRS CERTIFICATION

ASPRS congratulates these recently Certified and Re-certified individuals:

CERTIFIED PHOTOGRAMMETRISTS

Martin Filion, Certification #1579 Effective January 23, 2015, expires January 23, 2020

Amir Osman, Certification #1518 Effective January 26, 2015, expires January 26, 2020

CERTIFIED MAPPING SCIENTIST, REMOTE SENSING

Anna White, Certification #RS227 Effective January 27, 2015, expires January 27, 2020

CERTIFIED REMOTE SENSING TECHNOLOGIST

Catherine Darby, Certification #226RST Effective January 23, 2015, expires January 23, 2018

CERTIFIED MAPPING SCIENTIST, GIS/LIS

Levi Ladd, Certification #GS282 Effective March 5, 2015, expires March 5, 2020

Joel G. Murray, Certification #GS278 Effective January 23, 2015, expires January 23, 2020

Caroline M. Verworn, Certification #GS279 Effective Feb 11, 2015, expires Feb 11, 2020

CERTIFIED MAPPING SCIENTIST GIS/LIS INTERN

Nicole Hewitt, Certification #GS281GI Effective March 5, 2015, expires March 5, 2025

CERTIFIED GIS/LIS TECHNOLOGIST

Manuel Larsen Santos, Certification #280GST Effective March 2, 2015, expires March 2, 2018

ASPRS Certification validates your professional practice and experience. It differentiates you from others in the profession.

For more information on the ASPRS Certification program: contact certification@asprs.org visit http://www.asprs.org/membership/certification

RECERTIFIED PHOTOGRAMMETRISTS

David Lawrence Beattie, Certification #R1417 Effective August 26, 2014, expires August 26, 2019

Radha Krishna Kandukuri, Certification #R1439 Effective February 16, 2015, expires February 16, 2020

Claire Kiedrowski, Certification #R1244 Effective December 14, 2014, expires December 14, 2019

Gordon P. Peet, Certification #R1252 Effective January 25, 2015, expires January 25, 2020

Lori Phillips, Certification #R1227 Effective February 7, 2014, expires February 7, 2019

Mark S. Schall, Certification #R950 Effective February 17, 2015, expires February 17, 2020

Charles K. Toth, Certification #R1082 Effective March 18, 2014, expires March 18, 2019

Thomas J. Tucker, Certification #R1430 Effective November 10, 2014, expires November 10, 2019

RECERTIFIED MAPPING SCIENTIST, REMOTE SENSING

Yusuf I. Siddiqui, Certification #R149RS Effective February 1, 2015, expires February 1, 2020

RECERTIFIED MAPPING SCIENTISTS, GIS/LIS

Douglas E. Jacoby, Certification #R149GS Effective September 28, 2019, expires September 28, 2014

Yeo<mark>anny A. Venetsanos, Certification #R221GS</mark> Effective January 25, 2015, expires January 25, 2020



asprs

IMAGING & GEOSPATIAL INFORMATION SOCIETY



MAPPING MATTERS

The layman's perspective on technical theory and practical applications of mapping and GIS

BY Qassim A. Abdullah, PH.D., PLS, CP**

QUESTION:

Q: I was among the attendees of your session on the new ASPRS Map Accuracy Standards during the last ASPRS fall conference held in Denver in November 2014. Could you please elaborate more on the new standards, its similarity with the previous standards and how to use it?

Anonymous

Dr. Abdullah: PART II: In the January 2015 issue of "Mapping Matters", I introduced PART I of my answer to the question by introducing the new standard and the reasons behind its development. In the last couple decades, the Geospatial community witnessed tremendous changes in the mapping process due to the rapid advancements in data acquisition sensor technologies and the maturity of processing software and algorithms. Such changes created the opportunity and need for new standards in evaluating and quantifying the quality and the accuracy of the more sophisticated mapping products. Naturally, such changes in the mapping process deemed all previous legacy map accuracy standards; such as ASPRS Map Accuracy Standard of 1990 and the National Map Accuracy Standard (NMAS); obsolete and unable to represent today's more sophisticated mapping processes and products.

PART I also introduced the horizontal accuracy measure for Geospatial Data and how the accuracy class definition does not limit the classes to a certain ranking or certain number of classes as the legacy standards did. In PART II I will continue the discussions on horizontal accuracy and will introduce the vertical accuracy measure for Geospatial Data.

In PART I of my answer, I included an example that was provided in the new standard on how to convert a horizontal accuracy measure, according to the new standard, to its equivalent in the legacy ASPRS standard of 1990. A similar example was provided in the new standard on how to relate a horizontal accuracy measure, according to the new standard, to its equivalent in the legacy National Map Accuracy Standard (NMAS) of 1947 as illustrated in the following example:

Example 2: Converting the horizontal accuracy of a map or orthoimagery from the new ASPRS 2014 standard to the legacy of 1947.

Given: a map or orthoimagery with an accuracy of $RMSE_x$ = $RMSE_y$ = 15 cm according to the new 2014 standard,

compute the equivalent accuracy and map scale according to the legacy National Map Accuracy Standard (NMAS) of 1947, for the given map or orthoimagery.

Solution:

- 1. Because the accuracy figure of $\text{RMSE}_x = \text{RMSE}_y = 15 \text{ cm}$ is relatively small, it is safe to assume that such accuracy value is derived for a map with a scale larger than 1:20,000. Therefore, we can use the factor "1/30 inch."
- 2. Use the formula CMAS (CE90) = 2.1460 \times RMSE_x = 2.1460 \times RMSE_v

CE 90% = 2.1460×15 cm = 32.19 cm

- 3. Convert the CE 90% to feet 32.19 cm = 1.0561 foot
- 4. Use the NMAS accuracy relation of CE90% = 1/30 inch on the map, compute the map scale
 - CE 90% = $1/30 \times$ (ground distance covered by an inch of the map), or ground distance covered by an inch of the map = CE 90% \times 30 = 1.0561 foot \times 30 = 31.68 feet
- 5. The equivalent map scale according to NMAS is equal to 1" = 31.68 or 1:380

HORIZONTAL ACCURACY REQUIREMENTS FOR ELEVATION DATA

When it comes to the horizontal accuracy for elevation data, the new standard distinguishes between two sources of elevation data. Those are the ones produced from the photogrammetric process such as stereo-compilation and auto-correlation or the ones produced from modern scanning sensors such as LiDAR and IFSAR.

Photogrammetric Elevation Data: For elevation data derived from photogrammetric means such as stereo compilation or image-based auto-correlation, the horizontal accuracy equates to the horizontal accuracy class that would apply to planimetric data or digital orthoimagery produced from the same source imagery and the same aerial triangulation/ INS solution. Therefore, if the horizontal accuracy class for digital orthoimagery or planimetric data produced from certain imagery is $RMSE_x$ and $RMSE_y$ equal to10-cm, then the horizontal accuracy for any elevation data such as break lines, mass points, spot heights, or point cloud derived from stereo-pairs generated from the same imagery using the same

aerial triangulation/INS solution will also equate to $\rm RMSE_x$ and $\rm RMSE_y$ of 10-cm.

LiDAR Elevation Data: For the first time, the new standard provides users with a measure to estimate the horizontal accuracy of data derived from LiDAR. The new standard recognizes that the horizontal error in LiDAR derived elevation data is largely a function of positional error as derived from the Global Navigation Satellite System (GNSS), attitude (angular orientation) error (as derived from the INS) and flying altitude; and can be estimated based on these parameters. The standard provides the following equation to estimate the horizontal accuracy for an elevation dataset derived from LiDAR-derived:

VERTICAL ACCURACY REQUIREMENTS FOR ELEVATION DATA

The new standards changes the way we classify terrain categories by recognizing only two categories. In situations where the ground surface is not obscured by vegetation or manmade features, the new standard refers to such category as "Non Vegetated" terrain and whenever the terrain surface details are obscured by any feature, the new standard refers to such category as "Vegetated" terrain. Such categorization simplifies the way we deal with the elevation data and represents a departure from the lengthily and sometime meaningless categories used in the past. Similar to the

$$Lidar Horizontal Error(RMSE_r) = \sqrt{(GNSS \ positional \ error)^2 + \left(\frac{\tan(IMU \ error)}{0.55894170}x \ flying \ altitude\right)^2}$$

The above equation considers flying altitude (in meters), GNSS errors (radial, in cm), IMU errors (in decimal degrees), and other factors such as ranging and timing errors which are estimated to be equal to 25% of the orientation errors. The values for GNSS errors and the IMU errors can be estimated based on manufacturers' accuracy specifications for that GNSS or IMU unit.

The above equation can also be used to estimate the correct flying altitude if the desired horizontal accuracy figure for LiDAR data is agreed upon:

$$Flying \ Altitude \approx \frac{0.55894170}{\tan(IMU \ error)} \sqrt{(Lidar \ Horizontal \ Error \ (RMSEr))^2 - (GNSS \ positional \ error)^2}$$

Table 2 provides examples on the expected horizontal accuracy for LiDAR data collected from different altitudes.

Table 2 Expected Horizontal Errors (RMSEr) for Lidar Data in Terms of Flying Altitude

Altitude (m)	Positional RMSE _r (cm)	Altitude (m)	Positional RMSE _r (cm)
500	13.1	3,000	41.6
1,000	17.5	3,500	48.0
1,500	23.0	4,000	54.5
2,000	29.0	4,500	61.1
2,500	35.2	5,000	67.6

Although the new standard did not provide a specific equation to estimate the horizontal accuracy of elevation data derived from IFSAR, in my opinion, the above set of equations can safely be used for such purpose despite the different natures of the two technologies. Errors from sensor orientation angles determination, sensor positioning, and flying altitude are the major contributors to errors in the resulting products from these two different technologies assuming that both the LiDAR and IFSAR sensors are well manufactured, well calibrated, and the data were processed correctly. "such changes in the mapping process deemed all previous legacy map accuracy standards such as ASPRS Map Accuracy Standard of 1990 and the National Map Accuracy Standard (NMAS) obsolete and unable to represent today's more sophisticated mapping processes and products"

measure used for the horizontal accuracy classes, the new standard measures vertical accuracy in term of Root Mean Squares Error (RMSE) for non-vegetated terrain but uses 95% percentile for vegetated terrain due to the nature of random errors distribution for each case. Table 3 provides the vertical accuracy classes naming convention for any digital elevation data.

As it is the case with the horizontal accuracy classes, by not limiting the classes to a certain ranking or certain number of classes, the new standard offers great flexibility in accommodating any accuracy level obtained from current or future sensor technologies.

The Non-vegetated Vertical Accuracy at the 95% confidence level in non-vegetated terrain (NVA) is computed by multiplying the accuracy value of the Vertical Accuracy Class (or RMSEz) by 1.9600 while the Vegetated Vertical Accuracy (VVA) at the 95% confidence level in vegetated terrain is computed as the 95th percentile of the absolute value of vertical errors which is approximated to equal or less than 3.0 times the accuracy value of the Vertical Accuracy Class (or RMSEz). The new accuracy term, VVA, refers to all vegetated land cover categories combined, including tall weeds and crops, brush lands, and fully forested areas.

The new standard provides examples on vertical accuracy

and other quality criteria for ten common vertical accuracy classes, Table 4. To help users of the new standard during the transition period, the new standard provides examples to relate the ten vertical accuracy classes of Table 4 to their equivalents contours intervals from legacy ASPRS 1990 and NMAS 1947 standards as it is illustrated in Table 5. Contours interval given in Table 5 is provided only for comparison reasons and it should not be used in the new standard to measure vertical accuracy as the new standard no longer endorses the use of contour interval or map scale as indicator for map accuracy.

Table 3 Vertical Accuracy Standards for Digital Elevation Data

	Absolute Accuracy		Relative Accuracy (where applicable)			
Vertical Accuracy Class	RMSE _z Non-Vegetated (cm)	NVA at 95% Confidence Level (cm)	VVA at 95 [≞] Percentile (cm)	Within- Swath Hard Surface Repeatability (Max Diff) (cm)	Swath-to-Swath Non-Vegetated Terrain (RMSD ₂) (cm)	Swath-to-Swath Non-Vegetated Terrain (Max Diff) (cm)
X-cm	≤X	≤1.96*X	≤3.00*X	≤0.60*X	≤0.80*X	≤1.60*X

Table 4 Vertical Accuracy	/Quality Example:	s for Digital Elevation Data

	Absolute Accuracy			Relative Accuracy (where applicable)		
Vertical Accuracy Class	RMSE _z Non-Vegetated (cm)	NVA at 95% Confidence Level (cm)	VVA at 95 th Percentile (cm)	Within-Swath Hard Surface Repeatability (Max Diff) (cm)	Swath-to-Swath Non-Veg Terrain (RMSD ₂) (cm)	Swath-to-Swath Non-Veg Terrain (Max Diff) (cm)
1-cm	1.0	2.0	3	0.6	0.8	1.6
2.5-cm	2.5	4.9	7.5	1.5	2	4
5-cm	5.0	9.8	15	3	4	8
10-cm	10.0	19.6	30	6	8	16
15-cm	15.0	29.4	45	9	12	24
20-cm	20.0	39.2	60	12	16	32
33.3-cm	33.3	65.3	100	20	26.7	53.3
66.7-cm	66.7	130.7	200	40	53.3	106.7
100-cm	100.0	196.0	300	60	80	160
333.3-cm	333.3	653.3	1000	200	266.7	533.3

Table 5 Vertical Accuracy of the New ASPRS 2014 Standard Compared with Legacy Standards.

Vertical Accuracy Class	RMSE _z Non-Vegetated (cm)	Equivalent Class 1 contour interval per ASPRS 1990 (cm)	Equivalent Class 2 contour interval per ASPRS 1990 (cm)	Equivalent contour interval per NMAS (cm)
1-cm	1.0	3.0	1.5	3.29
2.5-cm	2.5	7.5	3.8	8.22
5-cm	5.0	15.0	7.5	16.45
10-cm	10.0	30.0	15.0	32.90
15-cm	15.0	45.0	22.5	49.35
20-cm	20.0	60.0	30.0	65.80
33.3-cm	33.3	99.9	50.0	109.55
66.7-cm	66.7	200.1	100.1	219.43
100-cm	100.0	300.0	150.0	328.98
333.3-cm	333.3	999.9	500.0	1096.49

"for the first time, the new standard provides users with a measure to estimate the horizontal accuracy of data derived from LiDAR."

As is the case for the horizontal accuracy conversion, the new standard provides the following examples to relate vertical accuracy measured according to the new standard to its equivalents in the legacy standards.

Example 3: Converting the Vertical Accuracy of an Elevation Dataset from the New Standard to the Legacy ASPRS Map Standard of 1990.

Given: an elevation data set with a vertical accuracy of RMSEz = 10 cm according to the new standard, compute the equivalent contour interval according to the legacy ASPRS map standard of 1990, for the given dataset.

Solution:

The legacy ASPRS map standard of 1990 states that: "The limiting rms error in elevation is set by the standard at one-third the indicated contour interval for welldefined points only. Spot heights shall be shown on the map within a limiting rms error of one-sixth of the contour interval."

Because both standards utilize the same RMSE measure to express the vertical accuracy, then the accuracy of the elevation dataset according to the legacy ASPRS map standard of 1990 is also equal to the given RMSEz = 10 cm.

Using the legacy ASPRS map standard of 1990 accuracy measure of RMSEz = 1/3 x contour interval (CI), the equivalent contour interval is computed according to the legacy ASPRS map standard of 1990 using the following formula:

 $CI = 3 \times RMSEz = 3 \times 10 \text{ cm} = 30 \text{ cm}$ with Class 1,

or CI = 15 cm with Class 2 accuracy

However, if the user is interested in evaluating the spot height requirement according to the ASPRS 1990 standard, then the results will differ from the one obtained above. The accuracy for spot heights is required to be twice the accuracy of the contours (one-sixth versus one-third for the contours) or:

For a 30 cm CI, the required spot height accuracy, RMSEz = $1/6 \times 30$ cm = 5 cm

Since our data is RMSEz = 10 cm, it would only support Class 2 accuracy spot elevations for this contour interval.

(TO BE CONTINUED)

The contents of this column reflect the views of the author, who is responsible for the facts and accuracy of the data presented herein. The contents do not necessarily reflect the official views or policies of the American Society for Photogrammetry and Remote Sensing and/or Woolpert, Inc.

Letter From Alan Mikuni continued from page 256

provided by these two papers on this latest disruption in the science and technology of ASPRS.

ASPRS, in recognition of the expanding role of UAS in society and The Society, established a UAS Division. ASPRS would appreciate your participation in this new activity. Visit http://uas.asprs.org to learn more. In October 2014, ASPRS' Northern California Region hosted a symposium and technical demonstration devoted exclusively to the topic of mapping using UAS. "UAS MAPPING 2014 RENO" was a gathering of 530 mapping science practitioners, scientists, researchers, manufacturers, software developers, and others interested in mapping with UAS. By most measures, the symposium was a success. I am pleased that, on September 29-30, 2015, ASPRS will be hosting "UAS MAPPING 2015 RENO". Becky Morton (chair of last year's symposium) and I will be co-chairing the 2nd symposium and technical demonstration. Please visit uasreno.org for further information, and I hope to see you in Reno in September!

Alan Mikuni PE CP

ASPRS Past President and Co-chair UAS MAPPING 2015 RENO

GeoBytes! ASPRS GIS Division — Free Online Seminars

The ASPRS GIS Division, in cooperation with CaGIS and GLIS, is sponsoring free online live seminars throughout the year.

Attention those seeking ASPRS Certification: ASPRS Online Seminars are a great way to gain Professional Development Hours!

> http://www.asprs.org/ GISD-Division/Online-Seminars.html

BOOKREVIEW


After having found the first edition a surprisingly easy read, not only accessible but packed with interest, your reviewer eagerly anticipated the arrival of this substantial textbook. The first intimation of change is in the list of authors: owing to the sad passing of Ian Harley in 2011, the team has been replenished by Jan Boehm, from the faculty of University College London, a powerhouse of close-range photogrammetry since before the Thompson years, when the discipline was grappling with issues such as the suitability of analog stereoplotters for closerange work and the transition from glass plates to film!

The first edition was published in 2006, an extended version of the German text *Nahbereichphotogrammetrie*, and was well received, leading to the authors being awarded the ISPRS Karl Kraus Medal in 2010. This new edition was required to cover huge advances in computer and imaging technologies – hence the *and 3D Imaging* in the title. The revision has been conscientious and thorough, with a wealth of new material in every chapter – this is no minor revision and prospective purchasers should not vacillate just because they already own the first edition.

After a short introduction chapter, the heart of the 684 page book consists of six long chapters. The sequence of topics treated follows that adopted in the first edition. Chapter 2 covers the underlying mathematics and does well to limit the treatment to methods that will be useful elsewhere in the book. With minor changes in the order, it covers the same topics as the first edition - coordinate systems, coordinate transformations, geometric elements and adjustment techniques. Chapter 3, on imaging technology, the longest in the book, includes both analog and digital systems, with a detailed description of systematic image errors. The chapter begins with the physics of image formation and proceeds through photogrammetric imaging concepts, geometry of the camera as a measuring device, system components, imaging systems, targeting and illumination, and 3D cameras and range systems. Some would quibble with this order, where physical principles and aberrations are followed by systematic errors, after which the imaging systems themselves are described, but it worked well for your reviewer and there is considerably more here than in the first edition.

Chapter 4 covers "Analytical Methods" with sections of roughly equally length on processing single and stereo images followed by a longer section on processing multiple images and bundle adjustment. The chapter ends with shorter sections on panoramic and multi-media photogrammetry.

The 110 pages on digital image processing that comprise chapter 5 are a pleasant read as the coverage is broad and the mathematics not too daunting. The concepts are clearly described and well illustrated. Appropriate space is devoted to least squares matching. While some readers will desire more detail in particular areas, the authors have done well to summarize considerable material, much of it in vibrant research fields, in a compelling way.



Close-Range Photogrammetry and 3D Imaging, 2nd Edition

Thomas Luhmann, Stuart Robson, Steven Kyle and Jan Boehm

Walter De Gruyter GmbH, Berlin/Boston, 2014. xviii and 684 pp. Softcover. \$112.00. ISBN 978-3-11-030269-1, e-ISBN 978-3-11-030278-3. 619 figures and 21 tables.

Reviewed by: Stewart Walker, MA, MScE, PhD, MBA, FBCartS, FRGS, FRICS, FRSPSoc, CP, BAE Systems, San Diego, California, USA.

The rapid coverage in chapter 6 of measuring tasks and systems reflects the authors' experience, the chapter proceeds through single-camera, stereoscopic and multi-image systems to passive surface-measuring systems. Two final sections in the chapter are a glimpse of two areas of innovation that command worldwide attention in the geospatial community, mobile mapping systems and unmanned aircraft systems, too young for more than scant coverage in the first edition. It is fluent and well illustrated - readers will expect much more in the third edition!

Chapter 7, "Measurement Design and Quality" is brimming with authoritative advice on project planning and camera calibration. The authors' almost unequalled experience is brought to bear here as they examine project planning, quality measures and performance testing, and strategies for camera calibration. New material relative to the first edition includes a sub-section on Monte Carlo simulation and importantly an entire section on quality measures and performance. Chapter 8, only 48 pages, on applications, provides instructive samples of completed projects. This is well illustrated and the short commentaries, including notes on typical accuracies, are insightful. The reader gains useful impressions not only of the challenges facing the close-range photogrammetrist but of the remarkable results that can be accomplished for a broad spectrum of clients.

The hundreds of references in chapter 9 begin with more than 50 textbooks and your reviewer was delighted to see the inclusion of *Multiple View Geometry* by Hartley and Zisserman, copies of which seems to adorn the desks of several of his colleagues! The long list of papers is divided into sections that parallel chapters 1 to 8 of the text. While some readers would be more comfortable with conventional references, in parentheses throughout the text, there is no doubt that dipping into chapter 9 for recommendations matching a particular section of the book is straightforward and provides sufficient material for the committed student or practitioner.

The book is generally well presented and is certainly well illustrated, though some diagrams are drab and many require careful study as details, captions and units on axes are often very small. Though the authors attempt to improve readability through consistent notation and four-color printing, resulting in numerous clear, extremely helpful diagrams, many graphics are too small and the color is insufficient: red symbology overlaid on panchromatic images, for example to show the results of matching, is often difficult to discern. In a few cases, the editorial standard slips, for example the odd word has not been changed from German to English, the undergraduate howler "principle point" slipped through at least twice and your reviewer could not find in chapter 9 the references cited in two captions to graphics. The curmudgeonly graphics may indicate an attempt to reduce price by seeking economies: in your reviewer's copy, despite careful handling, the transparent polythene layer or laminate on the outside of the cover began unattractively to peel before his first complete read! Nevertheless, this edition retains the cachet of a toprate, prize-winning textbook and includes comprehensive, informative updates. The list price is reasonable for 684 pages of this caliber and aspiring readers may secure lower street prices. Close-Range Photogrammetry and 3D Imaging is unhesitatingly recommended to undergraduates, graduate students, researchers and practitioners alike.

CORRECTION

The Citation in the ASPRS Positional Accuracy Standards for Digital Geospatial Data published in the March Issue of PE&RS on page 176 should have been as follows:

ASPRS, 2015. ASPRS Positional Accuracy Standards for Digital Geospatial Data, November 2014, Photogrammetric Engineering & Remote Sensing, Volume 81, No. 3, 53 p., URL: http://www.asprs.org/Standards-Activities.html, doi:10.14358/PERS.81.4.281.281.

HIGHLIGHT ARTICLES

Proposals Wanted

ASPRS is actively seeking Highlight Articles for publication in *PE&RS*

Highlight Articles are meant to extend the impact of *PE&RS* to an even broader range of readers. These articles are semi-technical or non-technical. Each article should address topics of broader interests with greater impact to the geospatial community, and accommodate the interests of readers with a diverse level of geospatial knowledge. Highlight Articles may:



review recent or historical developments in technology, industry or academia; discuss new or unusual approaches to common problems; address topics of common concerns or interests.

ASPRS is interested in articles of varied topics but are most interested in articles on:

- Use of UAS for mapping purposes
- Humanitarian activities/relief efforts facilitated by imaging and geospatial technologies
- Sports applications of photogrammetry
- Microsatellite platforms
- · Remote sensing projects by international teams
- Imaging and geospatial information programs/ initiatives in K-12 education
- Machine vision and artificial intelligence applied to imagery
- Remote sensing applications in the following industries; beer, wine, truffles
- Intelligent transportation systems facilitated by photogrammetry, remote sensing, imaging, and geospatial technologies
- · Cybersecurity related to geospatial information
- Privacy issues related to geospatial information (must be balanced and thoughtful presentation)

Please note: Highlight Articles are NOT peer-reviewed articles and should not contain lengthy lists of references or complex equations. They should contain high quality photos and graphics.

For more information, contact: Rae Kelley, Assistant Director-Publications at rkelley@asprs.org.

In Memoriam JIM MERCHANT



1947-2015

James "Jim" W. Merchant, Jr., professor of geography, died February 27, 2015. He was 67-years old. Among his survivors are wife, Loyola Caron; son, Karl; daughter, Anne; siblings, Rob Merchant, Wes Merchant, Betsy Phelps, Cathy Franklin; and eight nieces and nephews.

"Jim loved UNL and the School of Natural Resources," said SNR director John Carroll. "But more importantly, he loved geography and teaching students. When he was getting sick, the thing he was most concerned about were the students in his courses. We have lost a colleague, friend and true academic."

Born Nov. 10, 1947, to James W. and Emely (Wilson) Merchant, Sr., Merchant was a graduate of Towson State University in Towson, Maryland and the University of Kansas in Lawrence, Kansas, earning undergraduate, graduate and doctoral degrees, respectively.

He began his career as a senior remote sensing specialist with the Kansas Applied Remote Sensing Program at the University of Kansas Space Technology Center. He went on to serve as an assistant professor of geography at the University of Kansas from 1986 to 1989.

In 1989, Merchant moved from Kansas to Nebraska to accept a position as associate director of UNL's Center for Advanced Land Management Information Technologies (CALMIT). The addition of Merchant to the CALMIT team greatly enhanced and broadened the scope of the center's activities. His research in this position focused on land-cover mapping with coarse-resolution satellite data. He went on to serve as director of CALMIT from 2008 to 2011.

In addition to his appointments as a geography professor in SNR and as a research scientist in CALMIT, he held a courtesy professor appointment in the Department of Agronomy and Horticulture, and from 2001-2008 served as the Editor of PE&RS, the official journal of the American Society for Photogrammetry and Remote Sensing.

"Jim was thoughtful and articulate in his communications with other scholars and managers, and he worked to stay

connected – everyone knew Jim Merchant," said Don Rundquist, emeritus professor and former CALMIT director. "Jim had exceptional skill in dealing with the staff of governmental agencies and he definitely knew how to get things done. He was a major player in the widespread implementation of GIS technology in the state of Nebraska."

Merchant's research and teaching interests focused on applications of remote sensing and GIS in natural resources management and environmental assessment. He taught undergraduate and graduate courses in these areas, and also offered an annual professional seminar focusing on research methods and professional development in geography.

Merchant was a member of the Association of American Geographers, an elected fellow of the American Society for Photogrammetry and Remote Sensing, and co-founder of the MidAmerica GIS Consortium. Some of his awards include: John Wesley Powell Award from the U.S. Geological Survey (1997), Outstanding Contributions Award from the Nebraska GIS/ LIS Association (1999), Career Achievements Award from the MidAmerica GIS Consortium (2004), and Outstanding Service Award from the American Society for Photogrammetry and Remote Sensing (2008).

"Jim was a consummate citizen of both the School of Natural Resources and the geography program at UNL," said Paul Hanson, SNR associate director. "He readily volunteered to serve the unit and within the last several weeks was writing portions of SNR's current Academic Program Review document even though he was months away from his June 2015 retirement. On a more personal note, Jim frequently provided me with advice, particularly in the past year and a half, much of which helped me tremendously in my career. Jim will be greatly missed by those in SNR."

Photo courtesy of University of Nebraska-Lincoln School of Natural Resources

IGTF – RETHINKING THE ASPRS ANNUAL MEETING

If you have not been to an ASPRS conference in a while, come to this one. You will be surprised. This year's annual meeting in Tampa is going to be different. The venue is perfect for us, and we are continuing with the format changes that were so well-received at the recent UAS Mapping 2014 and Pecora 19/ISPRS meetings. The IGTF branding is more than mere marketing – it is a rethinking and reengineering of the ASPRS annual meeting into a more modern and energized conference format.

There will be more plenary talks, more networking time, fewer conflicting technical sessions, more exhibitor-friendly arrangements, and less time away from home. And, we are feeding attendees at lunchtime in the exhibit area. We are not giving up pre-conference workshops and committee meetings, although both will be scheduled more conveniently. We will still have oral sessions, but fewer of them, with increased prestige given to poster presenters. We will still present many, many awards.

The technical program will be very different, since it is being organized to align directly with the divisions and committees of the Society. Some time slots will emphasize technologies, while others will emphasize applications for those technologies, and still others will focus on cross-cutting themes. For example, there will be sessions on emerging 3D technologies, humanitarian applications of geospatial technology, and an in-depth session on the new ASPRS positional accuracy standards and how they are being applied to make better maps.

Enriching the technical program, ASPRS is happy, once again, to have as conference partners the geospatial experts from NGA and the commercial imagery evaluators/buyers from JACIE (NASA, USGS, NOAA, USDA). ASPRS is also excited to have new groups participating in our conference – the machine vision and pattern recognition folks from IAPR, the energy industry explorationists and environmentalists from GRSG NA, the transportation infrastructure folks from TRB, the geodetic survey and control people from AAGS, the cartographers from CaGIS, and the citizens serving communities from CAP, the US Air Force Auxiliary.

Also new this year is scuba diving in the shark tank. Yes, although few or none may do it, swimming with the sharks at the aquarium during the opening reception is possible, if you are qualified and will pay. The reception, by the way, will be Tampa is convenient to reach, and the downtown waterfront venue offers unusual local flavors, superb foamy libation, walkable sightseeing, and deep sea fishing. The sessions will be of high technical quality, some of which may be provocative. The plenary speakers will offer market

awareness (Jon Christopherson, with a survey of global commercial space assets), tell you where billions of dollars will be spent (Tim Stryker from the White House), and inspire you with applications of geospatial information that you may not have considered before (surprise speaker). And, on the UAS front, we will hold a joint panel discussion with AUVSI, simulcast between Atlanta and Tampa. Please join me and a thousand other colleagues in Tampa the first week of May.

held on the evening before the conference technical sessions start. If you are a "regular" at the annual conference, take

note, the timing of activities is also new this year.

Registration is open at http://conferences.asprs.org/ Tampa-2015/blog. To exhibit or otherwise sponsor the conference, contact Sheldon@asprs.org.

SPECIAL ISSUES

Proposals Wanted

Soliciting Special Issues for *PE&RS*

The ASPRS journal Photogrammetric Engineering and Remote Sensing (*PE&RS*) is interested in receiving proposals for Special Issues PERRS







NEW ASPRS POSITIONAL ACCURACY STANDARDS FOR DIGITAL GEOSPATIAL DATA RELEASED

The American Society for Photogrammetry and Remote Sensing (ASPRS) is pleased to announce the release of the new Positional Accuracy Standards for Digital Geospatial Data. The new standards are available at: http://www.asprs.org/ Standards-Activities.html. Readers can navigate to the ASPRS Positional Accuracy Standards for Digital Geospatial Data.

The new ASPRS accuracy standards fill a critical need for map users and map makers alike. For centuries, map scale and contour interval have been used as an indication of map accuracy. Users want to know how accurately they can measure different things on a map, and map makers want to know how accurate maps need to be in order to satisfy user requirements. Those contracting for new maps depend on some form of map accuracy standard to evaluate the tradeoff between the accuracy required vs. how much time and expense are justified in achieving it, and then to describe the accuracy of the result in a uniform way that is reliable, defensible, and repeatable.

The new ASPRS standards address recent innovations in digital imaging and nonimaging sensors, airborne GPS, inertial measurement units (IMU) and aerial triangulation (AT) technologies. Unlike prior standards, the new standards are independent of scale and contour interval, they address higher levels of accuracies achievable by the latest technologies (e.g. unmanned aerial systems and lidar mobile mapping systems), and they provide enough flexibility to be applicable to future technologies as they are developed. Finally, the new standards provide cross references to older standards, as well as detailed guidance for a wide range of potential applications.

No prior U.S. accuracy standard comprehensively addresses the current state of mapping technology, which is why the new ASPRS standards were developed. The National Map Accuracy Standards (NMAS), developed in 1947, are still used because they are simple, but there is no scientific correlation between those standards and current mapping methodologies. The ASPRS 1990 Standards were an improvement over NMAS; however, they did not do well in representing the capabilities of Lidar, orthoimagery, digital mapping cameras or other current technologies in wide-spread use today. The National Standard for Spatial Data Accuracy (NSSDA) is a reporting standard that references the old ASPRS 1990 standards and is cross-referenced in the new ASPRS standards. NSSDA provides no accuracy thresholds and does not by itself provide any new or updated guidance on how to select or specify an appropriate accuracy for intended applications.

The new ASPRS standards were developed by the ASPRS Map Accuracy Standards Working Group, a joint committee under the Photogrammetric Applications Division, Primary Data Acquisition Division and Lidar Division, which was formed for the purpose of reviewing and updating ASPRS map accuracy standards to reflect current technologies. A subcommittee of this group, consisting of Dr. Qassim Abdullah, Dr. David Maune, Doug Smith, and Hans Karl Heidemann, was responsible for drafting the document. Draft versions of the standard underwent extensive review, both within ASPRS as well as through public review by other key geospatial mapping organizations, prior to final approval by the ASPRS Board of Directors on November 17, 2014.

ASPRS WELCOMES NEW BOOK REVIEW EDITOR

Dr. Melissa Rura has accepted the Book Review Editor position for *Photogrammetric Engineering and Remote Sensing (PE&RS)*. For the past five years, this position was previously held by Dr. John Iiames of the U.S. EPA. We would like to thank John for all of his years of valuable service to ASPRS and *PE&RS* and welcome Melissa to our team.

Melissa J. Rura is the program coordinator for the United Methodist Neighborhood Centers of Memphis, Inc. and an alumnus of the University of Texas at Dallas in the department of Geospatial Information Science, where she was the recipient of the Science, Mathematics and Research for Transformation Scholarship for Service from the Department of Defense. She received her master's degree in civil engineering with an emphasis in Geomatics from Purdue University and her bachelor's degrees in mathematics and geography from Murray State University. Her research interests include image analysis, photogrammetry, and spatial statistics, specifically how these topics might be applied and implemented in real-world problems for more informed decision making.

If you are interested in submitting a book for review or being a reviewer for *PE&RS*, please contact Dr. Rura at bookreview@asprs.org.

PRE-REGISTRATION AND CALL FOR ABSTRACTS UAS MAPPING RENO

The second annual technical UAS symposium sponsored by the American Society for Photogrammetry and Remote Sensing (ASPRS) is scheduled



change is in the air

ASPRS UAS Technical Demonstration and Symposium September 29 – 30, 2015, Reno Nevada

for September 29-30, 2015 in Reno, Nevada. Expanding on the highly successful format and events of last year's symposium this year's event will include test flights, UAS data processing, and workshops.

The extended schedule is:

Saturday, September 26	UAS Test Flights
Sunday, September 27	UAS Test Flights
Monday, September 28	UAS Test Flight Data Processing Workshop (hosted by ASPRS)
	Exhibit Set-Up
	Opening Reception
Tuesday, September 29	Symposium and Technical Demonstration – Reno Ballroom
	UAS Live Demonstration
Wednesday, September 30	Symposium and Technical Demonstration – Reno Ballroom
Thursday, October 1	UAS Meetings and Workshops (open for vendors and agencies to host)

Highlights of the symposium:

- Demonstrations (in-flight) of UAS technologies
- Test flights and on-site data processing
- Data processing training workshops
- Collaboration opportunities among users, mapping professionals, government, academia, developers, and UAS product and service providers
- Exhibitor floor including attendee breaks and lunch
- Speakers and presentations on relevant UAS topics

Suggested attendees:

- Users and potential users of UAS products and services
- UAS product and service providers
- Aerial mapping, survey, and geospatial firms
- Companies with UAS interests and business plans
- Government agencies interested and involved in UAS technologies
- Government agencies driving the implementation of UAS policy
- UAS companies- software, hardware, system developers and integrators
- Academia, research institutions, UAS training institutions
- Students in geospatial, survey, robotics, UAS
- The geospatial community
- Geospatial media

Symposium Costs:

- ASPRS Member \$350
- Non-ASPRS Member \$400
- ASPRS Student \$250
- Exhibitor 650 (includes 2 registrants)

Call for Speakers and Workshops!

We are accepting abstracts for the technical program now. Presentations within the technical program are to be focused on educational aspects of UAS technology and implementation (minimizing product marketing). The program this year will expand the focus on applications of UAS technology as well as innovations in UAS hardware and software. Sign up on the Pre-Registration Link and indicate your interest in presenting, exhibiting, sponsoring, or providing a workshop. http://uasreno.org.

Pre-Register on the symposium website: http://uasreno.org.

Early Registration <u>Discount of 10% will be</u> available to pre-registrants!

IMAGERY PORTAL NAMING CONTEST – IDEAS NEEDED!

The ASPRS Data Preservation and Archiving Committee (DPAC) is nearing completion of work on a portal service for non-federal aerial photography. The portal is a keyword matching system allowing users to locate photography over areas of interest and to access contact information necessary to obtain reproductions or products. The portal will not host the imagery itself; instead, it will help people locate imagery that is NOT online. ASPRS and DPAC are providing this portal to the geospatial community in the hopes that the vast nonfederal archives of historic aerial imagery can be more easily searched and utilized.

We need your help in naming this portal service! Please email John Faundeen faundeen@ usgs.gov with your ideas. The individual or organization submitting the winning name will be announced at the Tampa Forum and will receive a copy of the book "Our Secret Little War." Vote early and often!

ASPRS MEMBERSHIP

ASPRS would like to welcome the following new members!

At Large

Alex Pearson

Columbia River David Christensen

Eastern Great Lakes James Mummert

> Heartland David Ambs

Mid-South John Braden **Pacific Southwest**

Larry Empleo, II James Graham Richard Inman Kadeem Reynolds Yiying Xiong

Potomac Gerard Jellison

Rocky Mountain Steve Cabiedes Adrian Sanchez

FOR MORE INFORMATION ON ASPRS MEMBERSHIP, VISIT HTTP://WWW.ASPRS.ORG/JOIN-NOW/

Your path to success in the geospatial community

ASPRSNEWS

JOURNAL STAFF

Publisher Dr. Michael Hauck, mhauck@asprs.org

Editor Russell G. Congalton, russ.congalton@unh.edu

Technical Editor Michael S. Renslow, renslow76@comcast.net

Assistant Editor Jie Shan, jshan@ecn.purdue.edu

Assistant Director — Publications Rae Kelley, rkelley@asprs.org

Electronic Publications Manager/ Graphic Artist Matthew Austin, maustin@asprs.org

> Manuscript Coordinator Jeanie Congalton, jcongalton@asprs.org

Circulation Manager Priscilla Weeks, pweeks@asprs.org

Advertising Sales Representative Sheldon Piepenburg, spiepenburg@wildblue.net

Contributing Editors

Grids & Datums Column Clifford J. Mugnier, cjmce@lsu.edu

> Book Reviews Melissa Rura, bookreview@asprs.org

Mapping Matters Column Qassim Abdullah, Mapping_Matters@asprs.org

> Behind the Scenes Jim Peters, jpeters@asprs.org

Website webmaster@asprs.org

INDUSTRYNEWS

ANNOUNCEMENTS

Optech is pleased to announce that it will deliver an Optech Galaxy airborne lidar to GeoTerra (formerly 3Di and Bergman Photographic Services), based in Eugene, Oregon. Optech Galaxy's PulseTRAKTM technology will be particularly useful for GeoTerra's upcoming western projects. GeoTerra will benefit greatly from PulseTRAK'sTM continuous operating envelope and swath tracking mode. These features specifically eliminate the multipulse challenge by providing seamless and wholly consistent datasets. PulseTRAKTM also provides vertical density of complex targets, such as forests, by capturing up to 8 discrete returns per pulse, enabling GeoTerra to more efficiently model forest structure and understory growth without the need for full-waveform recording.

Optech is pleased to announce delivery of an Optech Lynx SG1 Mobile MapperTM to Martinez Geospatial, Inc. The vehicle-mounted Lynx SG1, which creates survey-grade engineering models at highway speeds using its two 360° lidar scanners and high-resolution Ladybug® camera, was delivered to the Martinez Geospatial office in Minneapolis, Minnesota. Optech Services personnel trained the Martinez Geospatial team to operate the Lynx and leverage the advanced rectification algorithms and power of the highly automated Optech LMS Lidar Mapping Suite workflow, maximizing their efficiency and ability to consistently deliver highly accurate data to their clients. For further information, please contact www.optech.com.

To have your press release published in *PE&RS*, contact Rae Kelley, rkelley@asprs.org.

LizardTech®, a provider of software solutions for managing and distributing geospatial content, has released an updated GeoViewer for Windows application which is the fastest way to view MrSID and JPEG 2000 imagery and includes broad file format support. With this latest release, there are two options available, GeoViewer and GeoViewer Pro. GeoViewer is available as a free application enabling users to display raster imagery, LiDAR point clouds, and vector overlays. New features include the ability to connect to online base maps, combine local data with web map service (WMS) and JPIP sources, export imagery, save projects, and enjoy advanced display options like dynamic range adjustment. Additionally, GeoViewer Pro is available for \$50 and allows access to additional functionality, including support for printing, additional projection systems and advanced area measurement tools. To download or purchase GeoViewer, visit our website.

Save the Date!

ASPRS 2015 Annual Conference Tampa Bay Marriott Waterside Hotel Tampa, Florida May 4–8, 2015

ASPRS Manual of Remote Sensing, 4th Edition

Part 1: Systems

Chpt 1: Energy & Matter (Robert Ryan, rryan@i2rcorp.com) Chpt 2: Sensors & Platforms (Charles Toth, toth@cfm.ohio-state.edu) Chpt 3: New Technologies (Pierre LeRoux, pleroux@aerometric.com) Chpt 4: UAS (Costas Armenakis, armenc@yorku.ca) Chpt 5: Cal/Val (Ayman Habib, ahabib@purdue.edu) Part 2: Data Management Chpt 6: Archiving, Storage, & Retrieval Systems (John Faundeen, faundeen@usgs.gov; George Percivall, gpercivall@opengeospatial.org)

Chpt 7: Image Processing & Analysis Methods (Marguerite Madden, mmadden@uga.edu; Sergio Bernardes, sbernard.email@gmail.com)

Part 3: Applications

Chpt 8: Innovative Applications of RS (Bill Teng, william.i.teng@nasa.gov; Bill Philpot, wdp2@cornell.edu)

- Chpt 9: Information & Decision Support Systems (Stefan Falke, stefan.falke@ngc.com; Erin Robinson, erinrobinson@esipfed.org)
- Chpt 10: Societal Benefits (Rich Bernknopf, rbern@unm.edu; David Brookshire, brookshi@unm.edu)

Chpt 11: Space Policy & Space Law (Joanne Gabrynowicz, jgabryno@olemiss.edu; Karen Dacres, dd.esq4@gmail.com; Kevin O'Connell, kevin@innovativeanalytics.com; Kevin Pomfret, kpomfret@geolawpc.com)



HE IMAGING & GEOSPATIAL INFORMATION SOCIETY

Interested? Contribute your knowledge, expertise and material by contacting chapter leads.

Editorial team: Stan Morain, Editor-in-Chief (smorain@edac.unm.edu) Mike Renslow, Co-editor (renslow76@comcast.net) Amelia Budge, Co-editor (abudge@edac.unm.edu)

Overview and Current Status of Remote Sensing Applications Based on Unmanned Aerial Vehicles (UAVs)

Gonzalo Pajares

Abstract

Remotely Piloted Aircraft (RPA) is presently in continuous development at a rapid pace. Unmanned Aerial Vehicles (UAVs) or more extensively Unmanned Aerial Systems (UAS) are platforms considered under the RPAs paradigm. Simultaneously, the development of sensors and instruments to be installed onboard such platforms is growing exponentially. These two factors together have led to the increasing use of these platforms and sensors for remote sensing applications with new potential. Thus, the overall goal of this paper is to provide a panoramic overview about the current status of remote sensing applications based on unmanned aerial platforms equipped with a set of specific sensors and instruments. First, some examples of typical platforms used in remote sensing are provided. Second, a description of sensors and technologies is explored which are onboard instruments specifically intended to capture data for remote sensing applications. Third, multi-UAVs in collaboration, coordination, and cooperation in remote sensing are considered. Finally, a collection of applications in several areas are proposed, where the combination of unmanned platforms and sensors, together with methods, algorithms, and procedures provide the overview in very different remote sensing applications. This paper presents an overview of different areas, each independent from the others, so that the reader does not need to read the full paper when a specific application is of interest.

Introduction

Remote sensing refers to the technique of capturing information at a distance (remotely) by specific instruments (sensors). Traditionally, remote sensing has been associated with satellites or manned aircraft with a set of airborne sensors. In the last decade, the increasing developments and improvements in unmanned platforms, together with the development of sensing technologies installed onboard of such platforms, provide excellent opportunities for remote sensing applications. Indeed, they can offer high versatility and flexibility, as compared to airborne systems or satellites, and can operate rapidly without planned scheduling. In remote sensing operations with high human risk, lives can be safeguarded. Additionally, they can fly at low altitudes and slowly, with the ability of acquiring spatial and temporal high resolution data, representing important advantages against conventional platforms that have been broadly used over the years.

Watts *et al.* (2012), Dalamagkidis *et al.* (2012), and Anderson and Gaston (2013) provided a classification and use of platforms where an important issue that determines this classification is the altitude they can fly, ranging from a few meters up to 9,000 m or more. Micro- and nano- air vehicles can fly at low attitudes with limited flight duration because of their

battery or energy system's capabilities. There are vehicles with the ability to fly at medium and high altitudes with flight durations ranging from minutes to hours, i.e., from five minutes to 30 hours. The horizontal range of the different platforms is also limited by the power of the communications system, which should ensure contact with a ground station, again ranging from meters to kilometers. Communications using satellite input can also be used, expanding the operational range. There are several different categorizations for unmanned aerial platforms depending on the criterion applied (Nonami *et al.*, 2010). Perhaps the most extensive and current classifications can be found in Blyenburgh (2014) with annual revisions.

An auto platform or remotely controlled platform through a remote station together with a communication system, including the corresponding protocol, constitutes what is known an Unmanned Aircraft System (UAS) (Gertler, 2012). According to Yan et al. (2009) and Gupta et al. (2013), UAS are considered as the full system, including the aircraft, the remote control station and all of the ground support elements, communication links, air traffic control, and launching and recovery system, as may be required (this is the opinion of the Civil Aviation Authority (CAA, 2015)). Unmanned Aerial Vehicles (UAVs) are included in the category of UAS, i.e., they can fly autonomously, although they can be also remotely controlled (The UAV, 2015). From the standpoint of remote sensing, the equipment of UAS is required for capturing information, which is later conveniently handled (processed, analyzed, or stored), but the term "UAV" is commonly used in remote sensing. Therefore, in this paper, we will refer to UAVs under the perspective of remote sensing operations, including drones, gliders, (quad-, hexa-, octo-) copters, helicopters, balloon-launched gliders, airships, or stratospheric balloon systems and more broadly, any unmanned vehicle with the ability to fly auto-controlled using processors onboard, remotely controlled with human supervision based on a ground station (remotely piloted aircraft; RPA) or through another aerial vehicle under coordination. Certainly, from a strict point of view, all these systems should be considered as RPA systems, because they need human supervision; full autonomy is not generally yet achieved. Nevertheless, as mentioned earlier, throughout this paper we will refer to them as UAVs. This overview is focused on remote sensing applications based on small UAVs of different categories flying at relatively low altitudes with different take-off and landing systems, including Vertical-Take-Off-and-Landing (VTOL), where UAVs operate in different scenarios and situations. The potential use of UAVs

> Photogrammetric Engineering & Remote Sensing Vol. 81, No. 4, April 2015, pp. 281–329. 0099-1112/15/281–329 © 2015 American Society for Photogrammetry and Remote Sensing doi: 10.14358/PERS.81.4.281

Department of Software Engineering and Artificial Intelligence, Faculty of Informatics, University Complutense of Madrid, Madrid 28040, Spain (pajares@ucm.es).

When you are logged into the ASPRS website, go to this page:

http://www.asprs.org/Photogrammetric-Engineering-and-Remote-Sensing/2015-E-Journal-Members.html

Under **<u>PE&RS E-Journal Edition</u>** you will see the paragraph:

As a member or subscriber you have <u>full access to the peer reviewed articles</u>, hosted by MetaPress. **Please click <u>here</u> to access PE&RS peer reviewed articles in both the current issue and ten year's worth of back issues of the journal.**

Click on either of the links in that paragraph (from the web page, not this page) to access the peer-reviewed articles.

NON-MEMBERS/NON-SUBSCRIBERS

When you are logged into the ASPRS website, go to this page:

http://www.asprs.org/Photogrammetric-Engineering-and-Remote-Sensing/2015-E-Journal-Members.html

Under **<u>PE&RS E-Journal Edition</u>** you will see the paragraph:

As a member or subscriber you have <u>full access to the peer reviewed articles</u>, hosted by MetaPress. Please click <u>here</u> to access PE&RS peer reviewed articles in both the current issue and ten year's worth of back issues of the journal.

Click on either of the links in that paragraph (from the web page, not this page) to access the peer-reviewed articles.

NON-MEMBERS/NON-SUBSCRIBERS

When you are logged into the ASPRS website, go to this page:

http://www.asprs.org/Photogrammetric-Engineering-and-Remote-Sensing/2015-E-Journal-Members.html

Under **PE&RS E-Journal Edition** you will see the paragraph:

As a member or subscriber you have <u>full access to the peer reviewed articles</u>, hosted by MetaPress. **Please click <u>here</u> to access PE&RS peer reviewed articles in both the current issue and ten year's worth of back issues of the journal.**

Click on either of the links in that paragraph (from the web page, not this page) to access the peer-reviewed articles.

NON-MEMBERS/NON-SUBSCRIBERS

When you are logged into the ASPRS website, go to this page:

http://www.asprs.org/Photogrammetric-Engineering-and-Remote-Sensing/2015-E-Journal-Members.html

Under **<u>PE&RS E-Journal Edition</u>** you will see the paragraph:

As a member or subscriber you have <u>full access to the peer reviewed articles</u>, hosted by MetaPress. Please click <u>here</u> to access PE&RS peer reviewed articles in both the current issue and ten year's worth of back issues of the journal.

Click on either of the links in that paragraph (from the web page, not this page) to access the peer-reviewed articles.

NON-MEMBERS/NON-SUBSCRIBERS

When you are logged into the ASPRS website, go to this page:

http://www.asprs.org/Photogrammetric-Engineering-and-Remote-Sensing/2015-E-Journal-Members.html

Under **<u>PE&RS E-Journal Edition</u>** you will see the paragraph:

As a member or subscriber you have <u>full access to the peer reviewed articles</u>, hosted by MetaPress. **Please click <u>here</u> to access PE&RS peer reviewed articles in both the current issue and ten year's worth of back issues of the journal.**

Click on either of the links in that paragraph (from the web page, not this page) to access the peer-reviewed articles.

NON-MEMBERS/NON-SUBSCRIBERS

When you are logged into the ASPRS website, go to this page:

http://www.asprs.org/Photogrammetric-Engineering-and-Remote-Sensing/2015-E-Journal-Members.html

Under **<u>PE&RS E-Journal Edition</u>** you will see the paragraph:

As a member or subscriber you have <u>full access to the peer reviewed articles</u>, hosted by MetaPress. Please click <u>here</u> to access PE&RS peer reviewed articles in both the current issue and ten year's worth of back issues of the journal.

Click on either of the links in that paragraph (from the web page, not this page) to access the peer-reviewed articles.

NON-MEMBERS/NON-SUBSCRIBERS

When you are logged into the ASPRS website, go to this page:

http://www.asprs.org/Photogrammetric-Engineering-and-Remote-Sensing/2015-E-Journal-Members.html

Under **<u>PE&RS E-Journal Edition</u>** you will see the paragraph:

As a member or subscriber you have <u>full access to the peer reviewed articles</u>, hosted by MetaPress. **Please click <u>here</u> to access PE&RS peer reviewed articles in both the current issue and ten year's worth of back issues of the journal.**

Click on either of the links in that paragraph (from the web page, not this page) to access the peer-reviewed articles.

NON-MEMBERS/NON-SUBSCRIBERS

When you are logged into the ASPRS website, go to this page:

http://www.asprs.org/Photogrammetric-Engineering-and-Remote-Sensing/2015-E-Journal-Members.html

Under **<u>PE&RS E-Journal Edition</u>** you will see the paragraph:

As a member or subscriber you have <u>full access to the peer reviewed articles</u>, hosted by MetaPress. Please click <u>here</u> to access PE&RS peer reviewed articles in both the current issue and ten year's worth of back issues of the journal.

Click on either of the links in that paragraph (from the web page, not this page) to access the peer-reviewed articles.

NON-MEMBERS/NON-SUBSCRIBERS

When you are logged into the ASPRS website, go to this page:

http://www.asprs.org/Photogrammetric-Engineering-and-Remote-Sensing/2015-E-Journal-Members.html

Under **<u>PE&RS E-Journal Edition</u>** you will see the paragraph:

As a member or subscriber you have <u>full access to the peer reviewed articles</u>, hosted by MetaPress. **Please click <u>here</u> to access PE&RS peer reviewed articles in both the current issue and ten year's worth of back issues of the journal.**

Click on either of the links in that paragraph (from the web page, not this page) to access the peer-reviewed articles.

NON-MEMBERS/NON-SUBSCRIBERS

When you are logged into the ASPRS website, go to this page:

http://www.asprs.org/Photogrammetric-Engineering-and-Remote-Sensing/2015-E-Journal-Members.html

Under **<u>PE&RS E-Journal Edition</u>** you will see the paragraph:

As a member or subscriber you have <u>full access to the peer reviewed articles</u>, hosted by MetaPress. Please click <u>here</u> to access PE&RS peer reviewed articles in both the current issue and ten year's worth of back issues of the journal.

Click on either of the links in that paragraph (from the web page, not this page) to access the peer-reviewed articles.

NON-MEMBERS/NON-SUBSCRIBERS

When you are logged into the ASPRS website, go to this page:

http://www.asprs.org/Photogrammetric-Engineering-and-Remote-Sensing/2015-E-Journal-Members.html

Under **PE&RS E-Journal Edition** you will see the paragraph:

As a member or subscriber you have <u>full access to the peer reviewed articles</u>, hosted by MetaPress. **Please click <u>here</u> to access PE&RS peer reviewed articles in both the current issue and ten year's worth of back issues of the journal.**

Click on either of the links in that paragraph (from the web page, not this page) to access the peer-reviewed articles.

NON-MEMBERS/NON-SUBSCRIBERS

When you are logged into the ASPRS website, go to this page:

http://www.asprs.org/Photogrammetric-Engineering-and-Remote-Sensing/2015-E-Journal-Members.html

Under **<u>PE&RS E-Journal Edition</u>** you will see the paragraph:

As a member or subscriber you have <u>full access to the peer reviewed articles</u>, hosted by MetaPress. Please click <u>here</u> to access PE&RS peer reviewed articles in both the current issue and ten year's worth of back issues of the journal.

Click on either of the links in that paragraph (from the web page, not this page) to access the peer-reviewed articles.

NON-MEMBERS/NON-SUBSCRIBERS

When you are logged into the ASPRS website, go to this page:

http://www.asprs.org/Photogrammetric-Engineering-and-Remote-Sensing/2015-E-Journal-Members.html

Under **PE&RS E-Journal Edition** you will see the paragraph:

As a member or subscriber you have <u>full access to the peer reviewed articles</u>, hosted by MetaPress. **Please click <u>here</u> to access PE&RS peer reviewed articles in both the current issue and ten year's worth of back issues of the journal.**

Click on either of the links in that paragraph (from the web page, not this page) to access the peer-reviewed articles.

NON-MEMBERS/NON-SUBSCRIBERS

When you are logged into the ASPRS website, go to this page:

http://www.asprs.org/Photogrammetric-Engineering-and-Remote-Sensing/2015-E-Journal-Members.html

Under **<u>PE&RS E-Journal Edition</u>** you will see the paragraph:

As a member or subscriber you have <u>full access to the peer reviewed articles</u>, hosted by MetaPress. Please click <u>here</u> to access PE&RS peer reviewed articles in both the current issue and ten year's worth of back issues of the journal.

Click on either of the links in that paragraph (from the web page, not this page) to access the peer-reviewed articles.

NON-MEMBERS/NON-SUBSCRIBERS

When you are logged into the ASPRS website, go to this page:

http://www.asprs.org/Photogrammetric-Engineering-and-Remote-Sensing/2015-E-Journal-Members.html

Under **<u>PE&RS E-Journal Edition</u>** you will see the paragraph:

As a member or subscriber you have <u>full access to the peer reviewed articles</u>, hosted by MetaPress. **Please click <u>here</u> to access PE&RS peer reviewed articles in both the current issue and ten year's worth of back issues of the journal.**

Click on either of the links in that paragraph (from the web page, not this page) to access the peer-reviewed articles.

NON-MEMBERS/NON-SUBSCRIBERS

When you are logged into the ASPRS website, go to this page:

http://www.asprs.org/Photogrammetric-Engineering-and-Remote-Sensing/2015-E-Journal-Members.html

Under **<u>PE&RS E-Journal Edition</u>** you will see the paragraph:

As a member or subscriber you have <u>full access to the peer reviewed articles</u>, hosted by MetaPress. Please click <u>here</u> to access PE&RS peer reviewed articles in both the current issue and ten year's worth of back issues of the journal.

Click on either of the links in that paragraph (from the web page, not this page) to access the peer-reviewed articles.

NON-MEMBERS/NON-SUBSCRIBERS

When you are logged into the ASPRS website, go to this page:

http://www.asprs.org/Photogrammetric-Engineering-and-Remote-Sensing/2015-E-Journal-Members.html

Under **<u>PE&RS E-Journal Edition</u>** you will see the paragraph:

As a member or subscriber you have <u>full access to the peer reviewed articles</u>, hosted by MetaPress. **Please click <u>here</u> to access PE&RS peer reviewed articles in both the current issue and ten year's worth of back issues of the journal.**

Click on either of the links in that paragraph (from the web page, not this page) to access the peer-reviewed articles.

NON-MEMBERS/NON-SUBSCRIBERS

When you are logged into the ASPRS website, go to this page:

http://www.asprs.org/Photogrammetric-Engineering-and-Remote-Sensing/2015-E-Journal-Members.html

Under **<u>PE&RS E-Journal Edition</u>** you will see the paragraph:

As a member or subscriber you have <u>full access to the peer reviewed articles</u>, hosted by MetaPress. Please click <u>here</u> to access PE&RS peer reviewed articles in both the current issue and ten year's worth of back issues of the journal.

Click on either of the links in that paragraph (from the web page, not this page) to access the peer-reviewed articles.

NON-MEMBERS/NON-SUBSCRIBERS

When you are logged into the ASPRS website, go to this page:

http://www.asprs.org/Photogrammetric-Engineering-and-Remote-Sensing/2015-E-Journal-Members.html

Under **PE&RS E-Journal Edition** you will see the paragraph:

As a member or subscriber you have <u>full access to the peer reviewed articles</u>, hosted by MetaPress. **Please click <u>here</u> to access PE&RS peer reviewed articles in both the current issue and ten year's worth of back issues of the journal.**

Click on either of the links in that paragraph (from the web page, not this page) to access the peer-reviewed articles.

NON-MEMBERS/NON-SUBSCRIBERS

When you are logged into the ASPRS website, go to this page:

http://www.asprs.org/Photogrammetric-Engineering-and-Remote-Sensing/2015-E-Journal-Members.html

Under **<u>PE&RS E-Journal Edition</u>** you will see the paragraph:

As a member or subscriber you have <u>full access to the peer reviewed articles</u>, hosted by MetaPress. Please click <u>here</u> to access PE&RS peer reviewed articles in both the current issue and ten year's worth of back issues of the journal.

Click on either of the links in that paragraph (from the web page, not this page) to access the peer-reviewed articles.

NON-MEMBERS/NON-SUBSCRIBERS

When you are logged into the ASPRS website, go to this page:

http://www.asprs.org/Photogrammetric-Engineering-and-Remote-Sensing/2015-E-Journal-Members.html

Under **<u>PE&RS E-Journal Edition</u>** you will see the paragraph:

As a member or subscriber you have <u>full access to the peer reviewed articles</u>, hosted by MetaPress. **Please click <u>here</u> to access PE&RS peer reviewed articles in both the current issue and ten year's worth of back issues of the journal.**

Click on either of the links in that paragraph (from the web page, not this page) to access the peer-reviewed articles.

NON-MEMBERS/NON-SUBSCRIBERS

When you are logged into the ASPRS website, go to this page:

http://www.asprs.org/Photogrammetric-Engineering-and-Remote-Sensing/2015-E-Journal-Members.html

Under **<u>PE&RS E-Journal Edition</u>** you will see the paragraph:

As a member or subscriber you have <u>full access to the peer reviewed articles</u>, hosted by MetaPress. Please click <u>here</u> to access PE&RS peer reviewed articles in both the current issue and ten year's worth of back issues of the journal.

Click on either of the links in that paragraph (from the web page, not this page) to access the peer-reviewed articles.

NON-MEMBERS/NON-SUBSCRIBERS

When you are logged into the ASPRS website, go to this page:

http://www.asprs.org/Photogrammetric-Engineering-and-Remote-Sensing/2015-E-Journal-Members.html

Under **<u>PE&RS E-Journal Edition</u>** you will see the paragraph:

As a member or subscriber you have <u>full access to the peer reviewed articles</u>, hosted by MetaPress. **Please click <u>here</u> to access PE&RS peer reviewed articles in both the current issue and ten year's worth of back issues of the journal.**

Click on either of the links in that paragraph (from the web page, not this page) to access the peer-reviewed articles.

NON-MEMBERS/NON-SUBSCRIBERS

When you are logged into the ASPRS website, go to this page:

http://www.asprs.org/Photogrammetric-Engineering-and-Remote-Sensing/2015-E-Journal-Members.html

Under **<u>PE&RS E-Journal Edition</u>** you will see the paragraph:

As a member or subscriber you have <u>full access to the peer reviewed articles</u>, hosted by MetaPress. Please click <u>here</u> to access PE&RS peer reviewed articles in both the current issue and ten year's worth of back issues of the journal.

Click on either of the links in that paragraph (from the web page, not this page) to access the peer-reviewed articles.

NON-MEMBERS/NON-SUBSCRIBERS

When you are logged into the ASPRS website, go to this page:

http://www.asprs.org/Photogrammetric-Engineering-and-Remote-Sensing/2015-E-Journal-Members.html

Under **<u>PE&RS E-Journal Edition</u>** you will see the paragraph:

As a member or subscriber you have <u>full access to the peer reviewed articles</u>, hosted by MetaPress. **Please click <u>here</u> to access PE&RS peer reviewed articles in both the current issue and ten year's worth of back issues of the journal.**

Click on either of the links in that paragraph (from the web page, not this page) to access the peer-reviewed articles.

NON-MEMBERS/NON-SUBSCRIBERS

When you are logged into the ASPRS website, go to this page:

http://www.asprs.org/Photogrammetric-Engineering-and-Remote-Sensing/2015-E-Journal-Members.html

Under **<u>PE&RS E-Journal Edition</u>** you will see the paragraph:

As a member or subscriber you have <u>full access to the peer reviewed articles</u>, hosted by MetaPress. Please click <u>here</u> to access PE&RS peer reviewed articles in both the current issue and ten year's worth of back issues of the journal.

Click on either of the links in that paragraph (from the web page, not this page) to access the peer-reviewed articles.

NON-MEMBERS/NON-SUBSCRIBERS

When you are logged into the ASPRS website, go to this page:

http://www.asprs.org/Photogrammetric-Engineering-and-Remote-Sensing/2015-E-Journal-Members.html

Under **PE&RS E-Journal Edition** you will see the paragraph:

As a member or subscriber you have <u>full access to the peer reviewed articles</u>, hosted by MetaPress. **Please click <u>here</u> to access PE&RS peer reviewed articles in both the current issue and ten year's worth of back issues of the journal.**

Click on either of the links in that paragraph (from the web page, not this page) to access the peer-reviewed articles.

NON-MEMBERS/NON-SUBSCRIBERS

When you are logged into the ASPRS website, go to this page:

http://www.asprs.org/Photogrammetric-Engineering-and-Remote-Sensing/2015-E-Journal-Members.html

Under **<u>PE&RS E-Journal Edition</u>** you will see the paragraph:

As a member or subscriber you have <u>full access to the peer reviewed articles</u>, hosted by MetaPress. Please click <u>here</u> to access PE&RS peer reviewed articles in both the current issue and ten year's worth of back issues of the journal.

Click on either of the links in that paragraph (from the web page, not this page) to access the peer-reviewed articles.

NON-MEMBERS/NON-SUBSCRIBERS

When you are logged into the ASPRS website, go to this page:

http://www.asprs.org/Photogrammetric-Engineering-and-Remote-Sensing/2015-E-Journal-Members.html

Under **PE&RS E-Journal Edition** you will see the paragraph:

As a member or subscriber you have <u>full access to the peer reviewed articles</u>, hosted by MetaPress. **Please click <u>here</u> to access PE&RS peer reviewed articles in both the current issue and ten year's worth of back issues of the journal.**

Click on either of the links in that paragraph (from the web page, not this page) to access the peer-reviewed articles.

NON-MEMBERS/NON-SUBSCRIBERS

When you are logged into the ASPRS website, go to this page:

http://www.asprs.org/Photogrammetric-Engineering-and-Remote-Sensing/2015-E-Journal-Members.html

Under **<u>PE&RS E-Journal Edition</u>** you will see the paragraph:

As a member or subscriber you have <u>full access to the peer reviewed articles</u>, hosted by MetaPress. Please click <u>here</u> to access PE&RS peer reviewed articles in both the current issue and ten year's worth of back issues of the journal.

Click on either of the links in that paragraph (from the web page, not this page) to access the peer-reviewed articles.

NON-MEMBERS/NON-SUBSCRIBERS

When you are logged into the ASPRS website, go to this page:

http://www.asprs.org/Photogrammetric-Engineering-and-Remote-Sensing/2015-E-Journal-Members.html

Under **<u>PE&RS E-Journal Edition</u>** you will see the paragraph:

As a member or subscriber you have <u>full access to the peer reviewed articles</u>, hosted by MetaPress. **Please click <u>here</u> to access PE&RS peer reviewed articles in both the current issue and ten year's worth of back issues of the journal.**

Click on either of the links in that paragraph (from the web page, not this page) to access the peer-reviewed articles.

NON-MEMBERS/NON-SUBSCRIBERS

When you are logged into the ASPRS website, go to this page:

http://www.asprs.org/Photogrammetric-Engineering-and-Remote-Sensing/2015-E-Journal-Members.html

Under **<u>PE&RS E-Journal Edition</u>** you will see the paragraph:

As a member or subscriber you have <u>full access to the peer reviewed articles</u>, hosted by MetaPress. Please click <u>here</u> to access PE&RS peer reviewed articles in both the current issue and ten year's worth of back issues of the journal.

Click on either of the links in that paragraph (from the web page, not this page) to access the peer-reviewed articles.

NON-MEMBERS/NON-SUBSCRIBERS

When you are logged into the ASPRS website, go to this page:

http://www.asprs.org/Photogrammetric-Engineering-and-Remote-Sensing/2015-E-Journal-Members.html

Under **<u>PE&RS E-Journal Edition</u>** you will see the paragraph:

As a member or subscriber you have <u>full access to the peer reviewed articles</u>, hosted by MetaPress. **Please click <u>here</u> to access PE&RS peer reviewed articles in both the current issue and ten year's worth of back issues of the journal.**

Click on either of the links in that paragraph (from the web page, not this page) to access the peer-reviewed articles.

NON-MEMBERS/NON-SUBSCRIBERS

When you are logged into the ASPRS website, go to this page:

http://www.asprs.org/Photogrammetric-Engineering-and-Remote-Sensing/2015-E-Journal-Members.html

Under **<u>PE&RS E-Journal Edition</u>** you will see the paragraph:

As a member or subscriber you have <u>full access to the peer reviewed articles</u>, hosted by MetaPress. Please click <u>here</u> to access PE&RS peer reviewed articles in both the current issue and ten year's worth of back issues of the journal.

Click on either of the links in that paragraph (from the web page, not this page) to access the peer-reviewed articles.

NON-MEMBERS/NON-SUBSCRIBERS

When you are logged into the ASPRS website, go to this page:

http://www.asprs.org/Photogrammetric-Engineering-and-Remote-Sensing/2015-E-Journal-Members.html

Under **<u>PE&RS E-Journal Edition</u>** you will see the paragraph:

As a member or subscriber you have <u>full access to the peer reviewed articles</u>, hosted by MetaPress. **Please click <u>here</u> to access PE&RS peer reviewed articles in both the current issue and ten year's worth of back issues of the journal.**

Click on either of the links in that paragraph (from the web page, not this page) to access the peer-reviewed articles.

NON-MEMBERS/NON-SUBSCRIBERS

When you are logged into the ASPRS website, go to this page:

http://www.asprs.org/Photogrammetric-Engineering-and-Remote-Sensing/2015-E-Journal-Members.html

Under **<u>PE&RS E-Journal Edition</u>** you will see the paragraph:

As a member or subscriber you have <u>full access to the peer reviewed articles</u>, hosted by MetaPress. Please click <u>here</u> to access PE&RS peer reviewed articles in both the current issue and ten year's worth of back issues of the journal.

Click on either of the links in that paragraph (from the web page, not this page) to access the peer-reviewed articles.

NON-MEMBERS/NON-SUBSCRIBERS

When you are logged into the ASPRS website, go to this page:

http://www.asprs.org/Photogrammetric-Engineering-and-Remote-Sensing/2015-E-Journal-Members.html

Under **PE&RS E-Journal Edition** you will see the paragraph:

As a member or subscriber you have <u>full access to the peer reviewed articles</u>, hosted by MetaPress. **Please click <u>here</u> to access PE&RS peer reviewed articles in both the current issue and ten year's worth of back issues of the journal.**

Click on either of the links in that paragraph (from the web page, not this page) to access the peer-reviewed articles.

NON-MEMBERS/NON-SUBSCRIBERS

When you are logged into the ASPRS website, go to this page:

http://www.asprs.org/Photogrammetric-Engineering-and-Remote-Sensing/2015-E-Journal-Members.html

Under **<u>PE&RS E-Journal Edition</u>** you will see the paragraph:

As a member or subscriber you have <u>full access to the peer reviewed articles</u>, hosted by MetaPress. Please click <u>here</u> to access PE&RS peer reviewed articles in both the current issue and ten year's worth of back issues of the journal.

Click on either of the links in that paragraph (from the web page, not this page) to access the peer-reviewed articles.

NON-MEMBERS/NON-SUBSCRIBERS

When you are logged into the ASPRS website, go to this page:

http://www.asprs.org/Photogrammetric-Engineering-and-Remote-Sensing/2015-E-Journal-Members.html

Under **<u>PE&RS E-Journal Edition</u>** you will see the paragraph:

As a member or subscriber you have <u>full access to the peer reviewed articles</u>, hosted by MetaPress. **Please click <u>here</u> to access PE&RS peer reviewed articles in both the current issue and ten year's worth of back issues of the journal.**

Click on either of the links in that paragraph (from the web page, not this page) to access the peer-reviewed articles.

NON-MEMBERS/NON-SUBSCRIBERS

When you are logged into the ASPRS website, go to this page:

http://www.asprs.org/Photogrammetric-Engineering-and-Remote-Sensing/2015-E-Journal-Members.html

Under **<u>PE&RS E-Journal Edition</u>** you will see the paragraph:

As a member or subscriber you have <u>full access to the peer reviewed articles</u>, hosted by MetaPress. Please click <u>here</u> to access PE&RS peer reviewed articles in both the current issue and ten year's worth of back issues of the journal.

Click on either of the links in that paragraph (from the web page, not this page) to access the peer-reviewed articles.

NON-MEMBERS/NON-SUBSCRIBERS

When you are logged into the ASPRS website, go to this page:

http://www.asprs.org/Photogrammetric-Engineering-and-Remote-Sensing/2015-E-Journal-Members.html

Under **PE&RS E-Journal Edition** you will see the paragraph:

As a member or subscriber you have <u>full access to the peer reviewed articles</u>, hosted by MetaPress. **Please click <u>here</u> to access PE&RS peer reviewed articles in both the current issue and ten year's worth of back issues of the journal.**

Click on either of the links in that paragraph (from the web page, not this page) to access the peer-reviewed articles.

NON-MEMBERS/NON-SUBSCRIBERS

When you are logged into the ASPRS website, go to this page:

http://www.asprs.org/Photogrammetric-Engineering-and-Remote-Sensing/2015-E-Journal-Members.html

Under **<u>PE&RS E-Journal Edition</u>** you will see the paragraph:

As a member or subscriber you have <u>full access to the peer reviewed articles</u>, hosted by MetaPress. Please click <u>here</u> to access PE&RS peer reviewed articles in both the current issue and ten year's worth of back issues of the journal.

Click on either of the links in that paragraph (from the web page, not this page) to access the peer-reviewed articles.

NON-MEMBERS/NON-SUBSCRIBERS

When you are logged into the ASPRS website, go to this page:

http://www.asprs.org/Photogrammetric-Engineering-and-Remote-Sensing/2015-E-Journal-Members.html

Under **<u>PE&RS E-Journal Edition</u>** you will see the paragraph:

As a member or subscriber you have <u>full access to the peer reviewed articles</u>, hosted by MetaPress. **Please click <u>here</u> to access PE&RS peer reviewed articles in both the current issue and ten year's worth of back issues of the journal.**

Click on either of the links in that paragraph (from the web page, not this page) to access the peer-reviewed articles.

NON-MEMBERS/NON-SUBSCRIBERS

When you are logged into the ASPRS website, go to this page:

http://www.asprs.org/Photogrammetric-Engineering-and-Remote-Sensing/2015-E-Journal-Members.html

Under **<u>PE&RS E-Journal Edition</u>** you will see the paragraph:

As a member or subscriber you have <u>full access to the peer reviewed articles</u>, hosted by MetaPress. Please click <u>here</u> to access PE&RS peer reviewed articles in both the current issue and ten year's worth of back issues of the journal.

Click on either of the links in that paragraph (from the web page, not this page) to access the peer-reviewed articles.

NON-MEMBERS/NON-SUBSCRIBERS

When you are logged into the ASPRS website, go to this page:

http://www.asprs.org/Photogrammetric-Engineering-and-Remote-Sensing/2015-E-Journal-Members.html

Under **PE&RS E-Journal Edition** you will see the paragraph:

As a member or subscriber you have <u>full access to the peer reviewed articles</u>, hosted by MetaPress. **Please click <u>here</u> to access PE&RS peer reviewed articles in both the current issue and ten year's worth of back issues of the journal.**

Click on either of the links in that paragraph (from the web page, not this page) to access the peer-reviewed articles.

NON-MEMBERS/NON-SUBSCRIBERS

When you are logged into the ASPRS website, go to this page:

http://www.asprs.org/Photogrammetric-Engineering-and-Remote-Sensing/2015-E-Journal-Members.html

Under **<u>PE&RS E-Journal Edition</u>** you will see the paragraph:

As a member or subscriber you have <u>full access to the peer reviewed articles</u>, hosted by MetaPress. Please click <u>here</u> to access PE&RS peer reviewed articles in both the current issue and ten year's worth of back issues of the journal.

Click on either of the links in that paragraph (from the web page, not this page) to access the peer-reviewed articles.

NON-MEMBERS/NON-SUBSCRIBERS

When you are logged into the ASPRS website, go to this page:

http://www.asprs.org/Photogrammetric-Engineering-and-Remote-Sensing/2015-E-Journal-Members.html

Under **<u>PE&RS E-Journal Edition</u>** you will see the paragraph:

As a member or subscriber you have <u>full access to the peer reviewed articles</u>, hosted by MetaPress. **Please click <u>here</u> to access PE&RS peer reviewed articles in both the current issue and ten year's worth of back issues of the journal.**

Click on either of the links in that paragraph (from the web page, not this page) to access the peer-reviewed articles.

NON-MEMBERS/NON-SUBSCRIBERS

When you are logged into the ASPRS website, go to this page:

http://www.asprs.org/Photogrammetric-Engineering-and-Remote-Sensing/2015-E-Journal-Members.html

Under **<u>PE&RS E-Journal Edition</u>** you will see the paragraph:

As a member or subscriber you have <u>full access to the peer reviewed articles</u>, hosted by MetaPress. Please click <u>here</u> to access PE&RS peer reviewed articles in both the current issue and ten year's worth of back issues of the journal.

Click on either of the links in that paragraph (from the web page, not this page) to access the peer-reviewed articles.

NON-MEMBERS/NON-SUBSCRIBERS

ASPRS ASPRS Developed a the to success in the despatial community ASPRS Members Are Individuals Like You...

Become a member of the American Society for Photogrammetry and Remote Sensing (ASPRS), the premier international society of over 6,500 geospatial professionals from private industry, government, and academia. Together we advance imaging and geospatial information into the 21st century.

To join, go to www.asprs.org

IMAGING & GEOSPATIAL

NFORMATION SOCIETY

ASPRS Certification Program

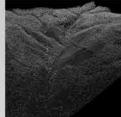
ASPRS certification is official recognition by one's colleagues and peers that an individual has demonstrated professional integrity and competence in his or her field.

Apply for certification as a

- Photogrammetrist
- Mapping Scientist Remote Sensing
- Mapping Scientist GIS/LIS
- Photogrammetric Technologist
- GIS/LIS Technologist
- Remote Sensing Technologist







asprs

CALENDAR

APRIL

17, GeoByte—Using LiDAR to Study Forests. For more information, visit http://www.asprs.org/GISD-Division/Online-Seminars.html.

MAY

4–8, The Imaging & Geospatial Technology Forum -IGTF 2015 and co-located JACIE Workshop, Tampa, Florida. For more information, visit www.asprs.org.

20-22, The Spatial Data Science Bootcamp, UC Berkeley. or more information, visit http://iep. berkeley.edu/iep?utm_source=GIS_assoc&utm_medium=IEPemail&utm_content=body-top&utm_campaign=spatial2015.

27-28, Geo Business 2015, London, UK. For more information, visit www.GeoBusinessShow.com.

29, GeoByte—A Legal Framework for UAVs: How We Get From Here to There? For more information, visit http://www.asprs.org/GISD-Division/Online-Seminars.html.

JUNE

9-12, **Optech Innovative Lidar and Imaging Solutions Conference (ILSC) 2015**, Toronto, Canada. For more information, visit www.optech.com/ilsc2015.

19, GeoByte—A Discussion of the USGS Base Lidar Specification, v. 2.0. For more information, visit http:// www.asprs.org/GISD-Division/Online-Seminars.html.

AUGUST

23-28, On the Map: American Cartography in 2015, Rio de Janeiro, Brazil. For more information, visit www. icc2015.org/

26-28, 14th International Symposium on Spatial and Temporal Databases 2015 (SSTD 2015), Seoul, South Korea. For more information, visit http://stem.cs.pusan. ac.kr/SSTD2015.

28, GeoByte—USGS Science Data Catalog – Data Visualization, Discovery and Use. For more information, visit http://www.asprs.org/GISD-Division/Online-Seminars.html.

SEPTEMBER

23-24, GIS in the Rockies, Denver, Colorado. For more information, visit http://www.gisintherockies.org/2015/.28-3 October, ISPRS Geospatial Week 2015, La Grande

Motte, France, For more information, visit www.isprsgeospatialweek2015.org.

NOVEMBER

2-5, 10th EARSeL Forest Fire Special Interest Group Workshop, Limassol, Cyprus. For more information, visit, www.ffsig2015.com.

8, Florida ASPRS Symposium, Florida Atlantic University (FAU). For more information, visit http://florida.asprs.org/.

9-13, "COSPAR 2015"—2nd Symposium of the Committee on Space Research (COSPAR): Water and Life in the Universe, Foz do Iguacu, Brazil. For more information, visit, http://cosparbrazil2015.org/.

20, GeoByte—GNSS Derived Heights. For more information, visit http://www.asprs.org/GISD-Division/Online-Seminars.html.

JULY 2016

30–August 7, "COSPAR 2016"—41st Scientific Assembly of the Committee on Space Research (COSPAR), Istanbul, Turkey. For more information, visit http://www.cospar-assembly.org.

To have your special event published in *PE&RS*, contact Rae Kelley, rkelley@asprs.org.

The ASPRS Foundation, Inc.

Support the advancement of understanding and use of spatial data for the betterment of humankind. Make a donation to The ASPRS Foundation today.



Advancing Imaging and Geospatial Information Science and Technology

www.asprsfoundation.org



FORTHCOMING ARTICLES

- Chris W. Strother, Marguerite Madden, Thomas R. Jordan, and Andrea Presotto, Lidar Detection of the Ten Tallest Trees in the Tennessee Portion of the Great Smoky Mountains National Park.
- Muhammad Abdullah Sohl, Patric Schlager, Klaus Schmieder, and H.M. Rafique, Bioenergy Crop Identification at Field Scale Using VHR Airborne CIR Imagery.
- Mehdi Mazaheri and Ayman Habib, Quaternion-Based Solutions for the Single Photo Resection Problem.
- *Chinsu Lin*, Deriving the Spatiotemporal NPP Pattern in Terrestrial Ecosystems of Mongolia Using MODIS Imagery.
- Cody P. Gillin, Scott W. Bailey, Kevin J. McGuire, and Stephen P. Prisley, Evaluation of Lidar-derived DEMs through Terrain Analysis and Field Comparison.
- Tammy E. Parece and James B. Campbell, Identifying Urban Watershed Boundaries and Area, Fairfax County, Virginia.
- *Min Wang, Yanxia Sun,* and *Guanyi Chen,* Refining High Spatial Resolution Remote Sensing Image Segmentation for Man-made Objects through a Collinear and Ipsilateral Neighborhood Model.
- Craig Rodarmel, Mark Lee, John Gilbert, Ben Wilkinson, Henry Theiss, John Dolloff, and Christopher O'Neill, The Universal Lidar Error Model.
- Deepika Uppala, Ramana Kothapalli, Srikanth Poloju, Sesha Sai Mullapudi, and Vinay Dadhwal, Rice Drop Discrimination Using Single Date RISATI Hybrid (RH, RV) Polarimetric Data.
- Xiang Shen, Guofeng Wu, Ke Sun, and Qingquan Li, A Fast and Robust Scan Line Search Algorithm for Object-to-Image Projection of Airborne Pushbroom Images.
- *Kurtis J. Nelson* and *Daniel Steinwand*, A Landsat Data Tiling and Compositing Approach Optimized for Change Detection in the Conterminous United States.
- Phil Wilkes, Simon D. Jones, Lola Suarez, Andrew Haywood, William Woodgate, Mariela Soto-Berelov, Andrew Mellor, and Andrew Skidmore, Understanding the Effects of ALS Pulse Density for Metric Retrieval Across Diverse Forest Types.

GEOBIA SPECIAL ISSUE

- Hugo Costa, Giles M. Foody, and Doreen S. Boyd, Integrating User Needs on Misclassification Error Sensitivity into Image Segmentation Quality.
- *Xueliang Zhang, Xuezhi Feng*, and *Pengfeng Xiao*, Multi-scale Segmentation of High-Spatial Resolution Remote Sensing Images Using Adaptively Increased Scale Parameter.
- Muditha K. Heenkenda, Karen E. Joyce, and Stefan W. Maier, Mangrove Tree Crown Delineation from High Resolution Imagery.
- Georgia Doxani, Konstantinos Karantzalos, and Maria Tsakiri-Strati, Object-based Building Change Detection from a Single Multispectral Image and Pre-existing Geospatial Information.
- Argyros Argyridis and Demetre P. Argialas, A Fuzzy Spatial Reasoner for Multi-Scale GEOBIA Ontologies.
- George Mitri, Mireille Jazi, and Devid McWethy, Assessment of Wildlife Risk in Lebanon Using Geographic Object-Based Image Analysis.
- *Nies S. Anders, Arie C. Seijmonsbergen*, and *Willem Bouten*, Rule Set Transferability for Object-Based Feature Extraction: An Example for Cirque Mapping.

ASPRS WEBINAR SERIES

Have you wanted to attend an ASPRS conference workshop but didn't have the time to spend away from the office? Are your travel funds limited?

> No problem. Here's why.



ASPRS Workshops are at your fingertips with the ASPRS Webinar Workshop Series. Now you can take popular ASPRS Workshops from your home or office through the ASPRS Webinar Workshop Series.

Just sign up and log in on the Webinar date. You will be able to interact with others attending the Webinar and ask questions, just as if you were attending the Workshop at one of our conferences. The only thing you'll miss is the coffee break!

> http://asprs.org/ Webinar-Series/

REVIEWERS FOR 2014

THANK YOU to the following people who have served as reviewers of peer-reviewed articles in *PE&RS* over the past year. These people provide the expertise needed to ensure the high quality of articles we publish each month. Anyone interested in serving as a reviewer should contact Dr. Russell G. Congalton, Editor-in-Chief of *PE&RS* at russ.congalton@unh.edu.

Sanchit Agarwal Manuel A. Aguilar Devrim Akca Nizar Abo Akel Mohammad Awrangjeb Manos Baltsavias Sam Batzli Dominik Bayer Behnaz Bigdeli Ann C. Burgess James Campbell Michael J. Campbell Robert Champoux R. S. Chatterjee Qi Chen Zhong Chen Liang Cheng Jonathan Chipman Russell G. Congalton Monica J. Cook Luke Copland Tina A. Cormier Michael Cramer Mattia Crespi Michele Crosetto Fabio Crosilla Nathan Currit Kevin Czajkowski Bon A Dewitt Kaichang Di Kevin E. Dobbs Sebastian d'Oleire-Oltmanns Ian Dowman Qian Du David L. Evans Neil Flood Clive S. Fraser Dean B. Gesch Edward Glenn Henry B. Glick Bruce Gorham Authur Ardeshir Goshtasby Jianyu Gu Qinghua Guo Avman F. Habib Atena Haghighattalab Dorothy Hall Jen-Yu Han

You Kyung Han Matthew Hansen Joann W. Harvey Christian Heipke Ana Hernando Gallego Scott Hetrick Eija Honkavaara Han Hu Xiangyun Hu Xianfeng Huang Xin Huang Jungho Im Karsten Jacobsen Ryan R. Jensen Inseong Jeong Wenjie Ji Guimin Jia Linhai Jing Jinha Jung Yoonseok Jwa Helmut Kager Kirsi Karila Joseph Knight Jenna Kovacs William J. Kramber Zahra ZL Lari Richard G. Lathrop Jr. Pierre le Roux Hao Li Na Li Peijun Li Shuang Li Yu-Ching Lin Desheng Liu XiaoHang Liu Ross S. Lunetta Ruijin Ma Ann L. Maclean Meghan Graham MacLean Steen Magnussen Joaquin Martinez Sanchez Greg Mauldin David F. Maune Daniel Maynard John McCombs Shawn McElmurry James Chris McGlone Ronald E. McRoberts

Joseph P. Messina Allan M. Mikuni Cristina Milesi George C. Miliaresis Edson Aparecido Mitishita Nathan Moore Michel Morgan Anthony Morse **Rupert Muller Riadh Munjy** Soe W. Mvint Pamela Nagler Jose Nascimento Kurtis Nelson Patricia Oliva Jarlath P. O'Neil-Dunne Mutlu Ozdogan Michael W. Palace Hongbo Pan Christopher E. Parrish **Christopher Post** Jean-Samuel Proulx-Bourgue Ruiliang Pu Lindi J. Quackenbush Alan Rea Fabio Remondino Dar A. Roberts V. F. Rodriguez-Galiano Andreas Roncat Petri Ronnholm Bahram Salehi Temuulen Sankey Amin Sarafraz Toni Schenk Yang Shao Zhenfeng Shao Masoome Shariat Yosio Shimabukuro George Sithole Ramesh Sivanpillai Paula Smit Douglas L. Smith Jim Smith Gunho Sohn Ben Somers Michael J. Starek Gregory L. Stensaas Jason M. Stoker

Benoit St-Onge Douglas A. Stow Donglian Sun John Szajgin **Balazs** Szekely Yihua Tan Pengjie Tao Pardhasaradhi Teluguntla Prasad S. Thenkabail Nancy Thomas Charles K. Toth Bobby Tuck Jason A. Tullis Martin van Leeuwen Anthony R. Vanozzi David Verbyla Matthew Vernier James E. Vogelmann George Vosselman Stewart Walker **Dongliang Wang** Min Wang Tiejun Wang Wei Wang Y.Q. Wang Timothy A Warner Leah Wasser Pakorn Watanachaturaporn Qihao Weng Benjamin E. Wilkinson Bo Wu Changshan Wu Joz Wu Abuduwasit Wulamu Michael A. Wulder Jing Xiao Feng Xie Jun Xiong Kamini Yadev Ashwin Yerasi Stephen R. Yool Junhee Youn Fan Zhang Liqiang Zhang Yongjun Zhang Yun Zhang Qing Zhu Zhe Zhu Demetrio Zourarakis

Geospatial Applications of Big Data Analytics

The volume of data created by an ever increasing number of remote sensing platforms and the capability of modern platforms to collect data at ever increasing spatial, spectral, and radiometric resolutions currently exceeds petabytes of data per year and is only expected to increase. The variety of geospatial data available for adding valuable information to traditional remote sensing imagery, including social media and sensors as part of the so-called internet of things (IoT) promises to add information value if it can be effectively integrated. The velocity of all this information is critical, as the information value of all this information degrades if it can not be processed in a timely manner not only for military, intelligence, and other traditional consumers of geospatial data but also for the new breed of geospatial data consumers in areas such as business analysis and logistics. Recent developments in information technology commonly referred to as 'Big Data' along with the related fields of data science and analytics will need to be brought to bear in order to process, analyze and realize the value of the overwhelming amount of geospatial data the remote sensing community is capable of generating.

This special issue of *Photogrammetric Engineering and Remote Sensing (PE&RS)* will focus on the application of advances in Big Data analytic techniques to geospatial applications in the commercial, government and academic remote sensing communities. Papers covering topics including, but not limited to, the following are invited for consideration:

- Technologic advances in hardware, storage, data management, networking and computing models such as virtualization and cloud computing for geospatial applications.
- Creative uses of Big Data innovations such as MapReduce, Hadoop, Big Table and NoSQL in geospatial processing.
- Usage of human-created, machine-created, structured and unstructured data in geospatial analytics including the integration of geospatial information from non-imaging sensors and the Internet of Things (IoT) with more traditional forms of geospatial information.
- Discovery of patterns in large volumes of geospatial data through analytic techniques such as data mining and predictive analytics in applications such as human geography.
- Development of new processing algorithms to handle large volumes of data, for instance through application of functional programming languages such as Lisp, R, and Clojure to geospatial applications.
- Creation of new visualization products that increase the understanding of large and diverse forms of information.

Authors must prepare manuscripts according to the PE&RS Instructions to Authors, published in each issue of PE&RS and also available on the ASPRS Website at www.asprs.org/pers/AuthorInstructions . All submissions will be peer-reviewed in accordance with PE&RS policy. Because of page limits, not all submissions recommended for acceptance by the review panel may be included in the Special Issue. Under this circumstance, the guest editors will select the most relevant papers for inclusion in the special issue. Papers that are reviewed favorably, but will not fit within the Special Issue, can be revised and submitted for review as a new paper to the PE&RS Editor-in-Chief for possible publication in a future regular issue of PE&RS.

DEADLINE FOR SUBMISSION OF MANUSCRIPTS: 05/01/15

TENTATIVE PUBLICATION DATE: 04/01/16

GUEST EDITORS:

Harold J Cline, Tomra Sorting Solutions, Mining

David Alvarez, Woolpert

PLEASE E-MAIL YOUR

MANUSCRIPT DIRECTLY TO: Harold Cline Email: harold.cline@tomra.com Phone: (720) 361-9033

IMPORTANT DATES:

Manuscripts Due: 05/01/15 Decision to Authors: 09/01/15 Final Papers Due: 10/01/15 Publication: 04/01/16

BOARD OF DIRECTORS

OFFICERS

President A. Stewart Walker* **BAE** Systems stewart.walker2@baesystems.com President-Elect E. Lynn Usery* U.S. Geological Survey usery@usgs.gov Vice President Charles Toth* OSU Center for Mapping toth@cfm.ohio-state.edu Past President Stephen D. DeGloria* Cornell University sdd4@cornell.edu Treasurer Donald T. Lauer* U.S. Geological Survey (Emeritus) lauerdc@gmail.com

BOARD MEMBERS

Alaska Region - 2016 Nicholas William Hazelton Coolgardie LLC nwjh@mac.com www.asprs.org/All-Regions/Alaska.html **Central New York Region - 2017** Jason Smith ITT Exelis - Geospatial Systems jason.smith@exelisinc.com www.asprs.org/All-Regions/Central-New-York.html **Columbia River Region - 2017** Marcus Glass 3Di mglass@3dimapping.com www.asprs.org/All-Regions/Columbia-River. html Eastern Great Lakes Region - 2017 Srinivasan Dharmapuri Michael Baker International dssrini@gmail.com www.asprs.org/All-Regions/Eastern-Great-Lakes.html Florida Region - 2016 Thomas J. Young Pickett & Associates jyoung@pickett-inc.com www.asprs.org/All-Regions/Florida.html **Geographic Information Systems** Division - 2015 David Alvarez,* CMS, GISP JMT Technology Group dalvarez@jmttg.com www.asprs.org/Divisions/GIS-Division.html Heartland Region - 2015 David W. Kreighbaum* NGA David.W.Kreighbaum@nga.mil www.asprs.org/All-Regions/Heartland.html Intermountain Region - 2016 Lucinda A. Clark Draper, UT 84020 cindyc1952@gmail.com www.asprs.org/All-Regions/Intermountain. html Lidar Division - 2016 Christopher Parrish NOAA chris.parrish@uwalumni.com www.asprs.org/Divisions/Lidar-Division.html

Mid-South Region - 2016 Haluk Cetin Murrav State University haluk.cetin@murraystate.edu www.asprs.org/All-Regions/Mid-South.html **New England Region - TBA** www.asprs.org/All-Regions/New-England. html North Atlantic Region - 2016 John Trunkwalter **BAE** Systems john.trunkwalter@baesvstems.com www.asprs.org/All-Regions/North-Atlantic. html Pacific Southwest Region-2015 Lorraine Amenda Towill, Inc. Lorraine.Amenda@towill.com www.asprs.org/All-Regions/Northern-California.html **Photogrammetric Applications** Division - 2016 Robert Thomas Integrity Applications, Inc. rthomas@integrity-apps.com www.asprs.org/Divisions/Photogrammetric-Applications-Division.html Potomac Region - 2017 Barbara A. Eckstein L-1 MCCLENDON beckstein@surfbest.net www.asprs.org/All-Regions/Potomac.html **Primary Data Acquisition Division** - 2017 Pierre le Roux Quantum Spatial pleroux@quantumspatial.com www.asprs.org/Divisions/Primary-Data-Aquisition-Division.html **Professional Practice Division - 2016** Michael Zoltek Pictometry International Corp. mike.zoltek@pictometry.com www.asprs.org/Divisions/Professional-Practice-Division.html Puget Sound Region - 2015 Terry A. Curtis WA DNR, Resource Map Sect. terrv.curtis@wadnr.gov www.asprs.org/All-Regions/Puget-Sound.html **Remote Sensing Applications Division** - 2016 James Stuart Blundell **Exelis Visual Information Systems** Stuart.Blundell@exelisvis.com www.asprs.org/Divisions/Remote-Sensing-Applications-Division.html **Rocky Mountain Region - 2015** Jeffrev M. Young* Centennial, CO 80115 jeffreymyoung@msn.com www.asprs.org/All-Regions/Rocky-Mountain. html Sustaining Members Council Chair - 2015 Brian E. Murphy Northrop Grumman Information Systems brian.murphy@ngc.com www.asprs.org/About-Us/Sustaining-Members-Council.html

WHO'S WHO IN ASPRS

Western Great Lakes Region - 2016 Douglas Fuller* Sheboygan, WI 53081 FullerDoug@charter.net www.asprs.org/All-Regions/Western-Great-Lakes.html

DIVISION OFFICERS

Geographic Information Systems Director: David Alvarez Assistant Director: Matthew D. Dunbar University of Washington mddunbar@uw.edu www.asprs.org/Divisions/GIS-Division.html Lidar Director: Christopher E. Parrish Assistant Director: Jason Stoker USGS jstoker@usgs.gov www.asprs.org/Divisions/Lidar-Division.html **Photogrammetric Applications** Director: Robert D. Thomas Assistant Director: Scott Perkins Surveying And Mapping (SAM) LLC sperkins@sam.biz www.asprs.org/Divisions/Photogrammetric-Applications-Division.html **Primary Data Acquisition** Director: Pierre le Roux Assistant Director: TBD www.asprs.org/Divisions/Primary-Data-Aquisition-Division.html **Professional Practice** Director: Michael J. Zoltek Assistant Director: Frank Taylor Midwest Aerial Photography frank@midwestaerialphoto.com www.asprs.org/Divisions/Professional-Practice-Division.html **Remote Sensing Applications** Director: James Stewart Blundell Assistant Director: John McCombs NOAA Coastal Services Center john.mccombs@noaa.gov www.asprs.org/Divisions/Remote-Sensing-Applications-Division.html SUSTAINING MEMBERS COUNCIL Chair: Brian Murphy

Vice Chair: Brenda S. Burroughs **Optech International** brendab@optechint.com http://www.asprs.org/About-Us/Sustaining-Members-Council.html

STUDENT ADVISORY COUNCIL

Chair: Patrick Adda University of New Brunswick padda@unb.ca Deputy Chair: Mingshu Wang University of Georgia mswang@uga.edu http://www.asprs.org/Students/Student-Advisory-Council.html

*Executive Committee Member

SUSTAININGMEMBERS

3D Laser Mapping LTD Bingham, Nottingham, United Kingdom www.3dlasermapping.com *Member Since: 2/2010*

Acute3D Sophia Antipolis, Cedex, France www.acute3d.com Member Since: 4/2014

Aerial Cartographics of America, Inc. (ACA) Orland, Florida www.aca-net.com *Member Since: 10/1994*

Aerial Services, Inc. Cedar Falls, Iowa www.AerialServicesInc.com Member Since: 5/2001

Aero-Graphics, Inc. Salt Lake City, Utah www.aero-graphics.com Member Since: 4/2009

AeroTech Mapping Inc. Las Vegas, Nevada www.atmlv.com *Member Since: 8/2004*

Aerovel Corporation White Salmon, Washington www.aerovelco.com Member Since: 10/2014

The Airborne Sensing Corporation Toronto, Ontario, Canada www.airsensing.com *Member Since: 1/2013*

Axis GeoSpatial, LLC Easton, Maryland www.axisgeospatial.com Member Since: 1/2005

Ayres Associates, Inc. Madison, Wisconsin www.AyresAssociates.com Member Since: 1/1953

Bohannan Huston, Inc. Albuquerque, New Mexico www.bhinc.com *Member Since: 11/1992* Cardinal Systems, LLC Flagler Beach, Florida www.cardinalsystems.net Member Since: 1/2001

Certainty 3D LLC Orlando, Florida www.certainty3d.com *Member Since: 11/2012*

CompassData, Inc. Centennial, Colorado www.compassdatainc.com Member Since: 3/2014

Dewberry Fairfax, Virginia www.dewberry.com Member Since: 1/1985

DigitalGlobe Longmont, Colorado www.digitalglobe.com Member Since: 7/1996

DMC International Imaging Ltd. Guildford, Great Britain www.dmcii.com Member Since: 3/2008

Dynamic Aviation Group, Inc. Bridgewater, Virginia www.dynamicaviation.com Member Since: 4/2003

Eagle Mapping, Ltd British Columbia, Canada www.eaglemapping.com Member Since: 1/1999

Environmental Research Incorporated Linden, Virginia www.eri.us.com Member Since: 8/2008

Esri Research Institute, Inc. Redlands, California www.esri.com *Member Since: 1/1987*

Fugro EarthData, Inc. (formally EarthData, Inc.) Frederick, Maryland www.earthdata.com *Member Since: 1/1994* GeoBC Victoria, Bristish www.geobc.gov.bc.ca Member Since: 12/2008

GEOconnexion International Cambridge, United Kingdom www.geoconnexion.com *Member Since: 11/2011*

GeoCue Corporation (formerly NIIRS10, Inc.) Madison, Alabama info@geocue.com Member Since: 10/2003

Global Science & Technology, Inc. Greenbelt, Maryland www.gst.com *Member Since: 10/2010*

GRW Aerial Surveys, Inc. Lexington, Kentucky www.grwinc.com *Member Since: 1/1985*

HyVista Corporation Castle Hill, Australia www.hyvista.com *Member Since: 3/2010*

ICAROS, Inc. Fairfax, Virginia www.lcaros.us Member Since: 2/2013

Intergraph (ERDAS Inc.) Norcross, Georgia www.intergraph.com/geospatial Member Since: 1/1985

Keystone Aerial Surveys, Inc. Philadelphia, Pennsylvania www.keystoneaerialsurveys.com Member Since: 1/1985

Kucera International Willoughby, Ohio www.kucerainternational.com Member Since: 1/1992

Lead'Air, Inc. (formerly Track'air BV) Kissimmee, Florida www.trackair.com *Member Since: 6/2001*

SUSTAININGMEMBERS

LizardTech Seattle, Washington www.lizardtech.com Member Since: 10/1997

Magnolia River Geospatial (formerly Aeroquest Optimal, Inc./Optimal Geomatics) Huntsville, Alabama www.magnolia-river.com *Member since: 2/2006*

MDA Information Systems LLC (formerly MDA Federal Inc.) Gaithersburg, Maryland www.mdaus.com Member Since: 1/1993 (rejoined in 2011)

Merrick & Company Greenwood Village, Colorado www.merrick.com/gis Member Since: 4/1995

Michael Baker Jr., Inc. Beaver, Pennsylvania www.mbakercorp.com Member Since: 1/1950

Microsoft UltraCam Team (Vexcel Imaging, GmbH) Graz, Austria www.microsoft.com/ultracam Member Since: 6/2001

NOAA National Geodetc Survey Silver Spring, Maryland www.ngs.noaa.gov Member Since: 7/2009

North West Group Calgary, Canada www.nwgeo.com Member Since: 1/1998

NSTec, Remote Sensing Laboratory Las Vegas, Nevada www.nstec.com Member Since: 7/2005

Observera, Inc. Chantilly, Virginia www.observera.com *Member Since: 7/1995* Optech Incorporated Toronto, Canada www.optech.ca Member Since: 1/1999

PANalytical NIR (formerly ASD) Boulder, Colorado www.asdi.com *Member Since: 1/1998*

PCI Geomatics Richmond Hill, Ontario, Canada www.pcigeomatics.com *Member Since: 1/1989*

Pickett & Associates, Inc. Bartow, Florida www.pickett-inc.com Member Since: 4/2007

Pictometry International Corp. Rochester, New York www.pictometry.com Member Since: 5/2003

Pix4D US, Inc. San Francisco, California www.pix4d.com Member Since: 10/2014

Riegl USA, Inc. Orlando, Florida www.rieglusa.com Member Since: 11/2004

Robinson Aerial Survey, Inc. (RAS) Hackettstown, New Jersey www.robinsonaerial.com Member Since: 1/1954

The Sidwell Company St. Charles, Illinois www.sidwellco.com *Member Since: 1/1973*

Spectral Evolution North Andover, Massachusetts www.spectralevolution.com *Member Since: 10/2010*

Surveying and Mapping (SAM), Inc. Austin, Texas www.saminc.biz Member Since: 12/2005 Towill, Inc. San Francisco, California www.towill.com *Member Since: 1/1952*

USDA/National Agricultural Statistics Service Fairfax, Virginia www.nass.usda.gov Member Since: 6/2004

U.S. Geological Survey Reston, Virginia www.usgs.gov Member Since: 4/2002

Visual Intelligence Systems, LP Houston, Texas www.visualintelligenceinc.com Member Since: 4/2014

Wilson & Company, Inc., Engineers & Architects Albuquerque, New Mexico www.wilsonco.com *Member Since: 3/2007*

Wiser Company, LLC Murfreesboro, Tennessee www.wiserco.com Member Since: 7/1997

Woolpert LLP Dayton, Ohio www.woolpert.com Member Since: 1/1985

XEOS Imaging Inc. Quebec, Canada www.xeosimaging.com Member Since: 11/2003

Photogrammetric Engineering and Remote Sensing (PE&RS)

Instructions for Authors Submitting a Manuscript for Peer Review

Authors submitting a new manuscript for peer review should follow these instructions. Failure to do so will result in the manuscript being returned to the author.

INTRODUCTION: The American Society for Photogrammetry and Remote Sensing (ASPRS) seeks to publish in *Photogrammetric Engineering & Remote Sensing (PE&RS)* theoretical and applied papers that address topics in photogrammetry, remote sensing, geographic information systems (GIS), the Global Positioning System (GPS) and/or other geospatial information technologies. Contributions that deal with technical advancements in instrumentation, novel or improved modes of analysis, or innovative applications of these technologies in natural and cultural resources assessment, environmental modeling, or the Earth sciences (atmosphere, hydrosphere, lithosphere, biosphere, or geosphere) are especially encouraged. In addition, papers dealing with the practical or applied aspects for these disciplines will be published as "Applications" papers (see additional instructions below).

REVIEW PROCEDURES: Manuscripts are peer reviewed and refereed by a panel of experts selected by the Editor. A double-blind review procedure is used. The identities and affiliations of authors are not provided to reviewers, nor are reviewers' names disclosed to authors. Our goal is to provide authors with completed reviews within 90 days of receipt of a manuscript by the Editor. Manuscripts accepted for publication will be returned to the author(s) for final editing before being placed in the queue for publication. Manuscripts not accepted will either be (1) rejected or (2) returned to the author(s) for revision and subsequent reconsideration by the review panel. Authors who do not revise and return a "to-be-reconsidered" manuscript within 90 days from receipt of reviews may have their manuscript withdrawn from the review process.

ENGLISH LANGUAGE: Authors whose first language is not English must have their manuscripts reviewed by an English-speaking colleague or editor to refine use of the English language (vocabulary, grammar, syntax). At the discretion of the Editor, manuscripts may be returned for English language issues before they are sent for review.

COVER LETTER: All submissions must also include a separate cover letter. Please modify the sample Cover Letter found at <u>http://www.asprs.org/pers/CoverLetter</u> and then convert it to a PDF file. It is important that we have the full names and titles (Dr. Russell G. Congalton not R. G. Congalton), complete mailing addresses, and email addresses of all the authors and any special instructions about the paper. Papers can not be submitted for review until this information is received by the editor. Also, the paper must be original work and not currently being considered for publication in any other journal. Finally, the authors must pay for any color figures in the manuscript and any page charges for articles longer than 7 journal pages. (Details on color costs can be found at <u>http://www.asprs.org/pers/ColorOrderForm.)</u>

"APPLICATIONS" PAPERS: A maximum of one "Applications" paper will be published each month as the last paper in the peer-reviewed section of *PE&RS*. The authors should follow all the instructions in this document. However, the "Applications" paper will be strictly limited to 7 journal pages. These papers will be peer-reviewed, but will emphasize the practical and applied aspects of our discipline. These papers must be identified by the author as an "Applications" paper in the cover letter and will be labeled as an "Applications" paper in the journal. **PREPARING A MANUSCRIPT FOR REVIEW:** Authors must submit papers electronically in PDF format. Care must be taken to remove the author(s) name(s) from the electronic document. Please remove all author identification from the Properties of Microsoft Word before creating the PDF. Verify under Properties in Adobe Reader that your identity has been removed.

FORMAT REQUIREMENTS: Manuscripts submitted for peer review must be prepared as outlined below. Manuscripts that do not conform to the requirements described below will be returned for format revisions before they are sent for review.

- 1 TYPING: All pages must be numbered at the bottom of the page. In addition, manuscripts must be single column and double-spaced. An 11 or 12-point font such as Times New Roman or Arial is preferred. Authors should use 8.5 by 11-inch or A4 International (210- by 297-mm) paper size, with 30-mm (1.25 inch) margins all around. For review purposes <u>every part of the manuscript</u> must be double-spaced, including title page/abstract, text, footnotes, references, appendices and figure captions. Manuscripts that are single-spaced or have no page numbers will be returned to authors.
- 2 PAPER LENGTH: Authors are encouraged to be concise. Published papers are generally limited to 7–10 journal pages. A 27-page manuscript (including tables and figures), when typed as indicated above, equals about 7 journal pages. Authors of published papers will be charged \$125/page for each page exceeding 7 journal pages. These page charges must be paid before publication; without exception. (Details on page charges are included on the Offprint and Extra Page Order Form, available at http://www.asprs.org/PE-RS-Submissions-Policy-and-Guidelines/Offprint-Order-Form.html).
- 3 TITLE/ABSTRACT: Authors should strive for titles no longer than eight to ten words. The first page of the paper should include the title, a one-sentence description of the paper's content to accompany the title in the *PE&RS* Table of Contents, and the abstract. To facilitate the blind review process, authors' names, affiliations, and addresses must be provided only in a separate cover letter, not on the title page. Authors should indicate both their current affiliation and, if different, their affiliation at the time the research was performed. Following the title and one-sentence and on the same page must be the abstract. All manuscripts submitted for peer review must include an abstract of 150 words or less. The abstract should include information on goals, methods and results of the research reported. The rest of the paper should begin on the second page.
- **4 FIGURES AND TABLES:** All figures and tables must be cited in the text. Authors should note that figures and tables will usually be reduced in size by the printer to optimize use of space, and should be designed accordingly. For purposes of peer review, figures and tables can be embedded in the manuscript. However, it should be noted that papers, once accepted, will require that all figures be included as separate files (see instructions for accepted papers) If the manuscript contains copyrighted imagery, a copyright statement must be included in the caption (e.g., ©SPOT Image, Copyright [year] CNES).

- **5 COLOR ILLUSTRATIONS:** Authors should use black and white illustrations whenever possible. Authors who include color illustrations will be charged for the cost of color reproduction. These costs must be paid before an article is published. Details on color costs can be found at <u>http://www.asprs.org/pers/ColorOrderForm</u>. Authors should indicate in the cover letter that they have the funds to pay for any color figures in their paper.
- 6 METRIC SYSTEM: The metric system (SI Units) will be employed throughout a manuscript except in cases where the English System has special merit stemming from accepted conventional usage (e.g., 9- by 9-inch photograph, 6-inch focal length). Authors should refer to "Usage of the International System of Units," *Photogrammetric Engineering & Remote Sensing*, 1978, 44 (7): 923-938.
- 7 EQUATIONS: Authors should express equations as simply as possible. They should include only those equations required by an average reader to understand the technical arguments in the manuscript. Manuscripts that appear to have excessive mathematical notation may be returned to the author for revision. Whenever possible, authors are encouraged to use the Insert and Symbol capabilities of Microsoft Word to build simple equations. If that is not possible, the author must indicate in the cover letter which software was used to create the equations. *Microsoft Equation, Microsoft Equation Editor, or MathType* format should be used only if absolutely necessary. Equations must be numbered, but unlike tables, figures, color plates, and line drawings should be embedded in the text file.
- 8 **REFERENCES:** A complete and accurate reference list is essential. Only works cited in the text should be included. Cite references to published literature in the text in alphabetical order by authors' last names and date, as for example, Jones (1979), Jones and Smith (1979) or (Jones, 1979; Jones and Smith, 1979), depending on sentence construction. If there are more than two authors, they should be cited as Jones et al. (1979) or (Jones *et al.*, 1979). Personal communications and unpublished data or reports should not be included in the reference list but should be shown parenthetically in the text (Jones, unpublished data, 1979). Format for references will be as follows:

BOOKS:

Falkner, E., 1995. Aerial Mapping: Methods and Applications, Lewis Publishers, Boca Raton, Florida, 322 p.

ARTICLES (OR CHAPTERS) IN A BOOK:

Webb, H., 1991. Creation of digital terrain models using analytical photogrammetry and their use in civil engineering, *Terrain Modelling in Surveying and Civil Engineering* (G. Petrie and T.J.M. Kennie, editors), McGraw-Hill, Inc., New York, N.Y., pp. 73-84.

JOURNAL ARTICLES:

Meyer, M.P., 1982. Place of small-format aerial photography in resource surveys, *Journal of Forestry*, 80(1):15-17.

PROCEEDINGS (PRINTED):

Davidson, J.M., D.M. Rizzo, M. Garbelotto, S. Tjosvold, and G.W. Slaughter, 2002. Phytophthora ramorum and sudden oak death in California: II. Transmission and survival, *Proceedings of the Fifth Symposium on Oak Woodlands: Oaks in California's Changing Landscape*, 23-25 October 2001, San Diego, California (USDA Forest Service, General Technical Report PSW-GTR-184, Pacific Southwest Forest and Range Experiment Station, Berkeley, California), pp. 741-749.

PROCEEDINGS (CD-ROM):

Cook, J.D., and L.D. Ferdinand, 2001. Geometric fidelity of Ikonos imagery, *Proceedings of the ASPRS 2001 Annual Convention*, 23-27 April, St. Louis, Missouri (American Society for Photogrammetry and Remote Sensing, Bethesda, Maryland), unpaginated CD-ROM.

THESIS AND DISSERTATIONS:

Yang, W., 1997. *Effects of Spatial Resolution and Landscape Structure on Land Cover Characterization*, Ph.D. dissertation, University of Nebraska-Lincoln, Lincoln, Nebraska, 336 p.

WEBSITE REFERENCES:

Diaz, H.F., 1997. Precipitation trends and water consumption in the southwestern United States, USGS Web Conference, URL: http://geochange.er.usgs.gov/sw/changes/ natural/diaz/, U.S. Geological Survey, Reston, Virginia (last date accessed: 15 May 2002).

- **9** ACKNOWLEDGMENTS: In keeping with the process of blind reviews, authors are asked not to include acknowledgments in manuscripts submitted for peer review. An acknowledgment may reveal a considerable amount of information for reviewers that is not necessary or desirable for their evaluation of the manuscript. After a manuscript is accepted for publication, the lead author will be encouraged to insert appropriate acknowledgments.
- **INFORMATION ON MANUSCRIPT REVIEW PROCEDURES:** Corresponding authors of manuscripts submitted for review will receive an e-mail from the Editor acknowledging receipt of the manuscript. Details on *PE&RS* Manuscript Review Procedures can be found at http:// www.asprs.org/pers/ReviewProcedure.

MANUSCRIPT SUBMISSION: All peer-reviewed manuscripts should be emailed to:

Dr. Russell G. Congalton, Editor-in-Chief *Photogrammetric Engineering & Remote Sensing* 4 Ryan Way Durham, NH 03824 USA E-mail: russ.congalton@unh.edu; Tel.: (603) 862-4644

SPECIAL ISSUE MANUSCRIPT SUBMISSION: These instructions also apply to manuscripts submitted for a Special Issue. However, Special Issue manuscripts and Cover Letters should be sent directly to the Guest Editor, not to Dr. Congalton. Please refer to the Special Issue Call for Papers for the Guest Editor contact information.

NOTE: Authors should NOT MAIL MANUSCRIPTS TO ASPRS HEADQUARTERS. This will cause the review to be delayed.

**Instructions last updated January 2013

Everyone will benefit if YOU Make a commitment to *Your* Profession and Join ASPRS Today. aspr Which membership is right for me? ASPRS membership is for one year (12 months). Dues for Active and Associate members in the United States includes a printed copy of PE&RS in addition to access to the electronic version. Beginning with the January 2014 issue of PE&RS, all ASPRS members outside of the USA will only receive access to the full digital edition of the journal rather than the printed copy that has been routinely mailed. Dues for Non-US members will now be the same as the U.S. domestic (U.S. based) rate without the added postage surcharge. Dues for all Student members residing in the US, and outside of the U.S., including Mexico and Canada, receive a Full digital version of PE&RS only. Please note: Dues for all members in Canada include GST. Membership renewal is based on the anniversary date of the month you joined. Membership certificates are available for an additional charge (see below). Please allow 4-6 weeks for delivery of your membership materials. Active • Involved or interested in the practice of photogrammetry, remote sensing, and/or geographic information systems and related sciences. • Full member benefits including; the right to vote and hold office, discounts on ASPRS conference registration fees, group insurance policy, eligibility for awards, discounts off ASPRS publications. □ \$150.00 Domestic, 2nd Class □ \$158.00 Canada¹ □ \$150.00 Foreign Associate An Associate Member shall NOT yet have reached the age of 35; shall pay dues that are approximately two-thirds of the full member dues. Eligible for this membership for a period of no more than five consecutive years; and may not revert to Student Member status. A person is not eligible for Associate Member status if he/she has previously held Member status. Associate Members shall be entitled to the same rights and privileges of the Society as an Active Member. \$100.00 Domestic, 2nd Class □ \$105.00 Canada¹ □ \$100.00 Foreign Student A Student Member shall be working towards a degree at a university or college. Certification of student status (examples may include copies of student identification or current registration, faculty or sponsor signature, etc.) is required for each year of student membership. Attach a copy of your student ID or certifying faculty name and institution A person is not eligible for student membership if he/she has previously held an Active or Associate Member status. Student members do not vote or hold office until they advance to Associate Membership. **□** \$53.00 \$50.00 Domestic Canada¹ □ \$60.00 Foreign Membership Certificate Hand-engrossed, framable certificate of membership is availble for additional charge. 🛛 \$20.00 Member Sponsorship (not mandatory) Method of Payment: Payment must be Sponsor's Member ID: submitted with application. Sponsor's Name: Payment must be made in US Dollars drawn on a US Member Information Bank or appropriate credit card. Make checks payable Technical Division Preferences: Number the following 6 ASPRS divisions in to ASPRS. order of preference where your primary interests lie so you can be kept up to

date on their activities (Order of Preferen	ce 1–6).
GIS Geographic Information Systems	PA Photogrammetric Applications
PDA Primary Data Acquisition	PP Professional Practice

Lidar Division (new)	
 New Member Renewal (ID num Mr. Ms. Dr. other: 	
Year of birth*:	
Name (please print):	
Check appropriate box for mailing address \Box home \Box business	
Address:	
Country:	
Company's name/workplace:	
Business Phone**:	Home Phone**:
fax**:	e-mail**:
*Required for Associate Members **DO NOT PUBLISH: D Business Phone	🗆 Home Phone 🗖 Fax 🗖 E-mail

Check (Print name on check.)

□ Visa □ MasterCard □ American Express Discover

Expires (MO/YR)

Date

Credit Card Account Number

Signature

Total Amount Enclosed: \$


Membership dues includes an annual subscription to PE&RS. Non-member subscription price is \$660.00 (libraries, universities, private companies etc.) Members may NOT deduct the subscription price from dues. ASPRS is an educational organization exempt from taxation under the 501(c) (3) code of the Internal Revenue Service. Dues payments are not deductible as a charitable contribution for federal tax purposes, but may be deductible as a business expense. Please check with your tax preparer.

Dues for Active and Associate domestic members includes Second Class Postage for PE&RS. Student members residing in the US, outside of the U.S., including Mexico and Canada, receive a Full digital version of PE&RS only.

¹DUES INCLUDES GST. (ASPRS is required by the Canada Customs and Revenue Agency to collect 5% of the total amount of dues for Canada's Goods and Services Tax -#135123065.)

5410 Grosvenor Lane, Suite 210, Bethesda, Maryland 20814-2144 · tel 301.493.0290 · fax 301.493.0208 · email asprs@asprs.org · www.asprs.org

What does an ASPRS Member look like?



JoinASPRS(American Society for Photogrammetry and Remote Sensing), the premier international society of over 6,500 geospatial professionals from private industry, government, and academia. Together we advance imaging and geospatial information into the 21st century.

Geospatial professionals are critically needed to help rebuild our country's infrastructure. In this age of economic and environmental uncertainty, you are essential to building the tools for inventorying resources, monitoring change, and predicting the outcome of management and policy decisions across space and time. ASPRS provides you with a forum for networking, scientific exchange, consensus building, and outreach.



ASPRS Certification Program

A clear level of standard in an unclear environment

http://www.asprs.org/Certification-Program/Introduction-to-ASPRS-Certification-Program.html



